CITY OF SURREY

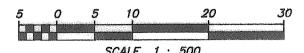
BY-LAW NO. 15175

A by-law to stop up and close portions of Walkway at 14200 Block of 33 Avenue.

WHEREAS	the Council of the City of Surrey, pursuant to Section 527(1) of the <i>Local</i>	
Government	Act, R.S.B.C. 1996, c.323, as amended, may by by-law, stop up and close to	О
traffic a high	way or any portion of a highway;	
NOW, THEF	REFORE, the Council of the City of Surrey, in open meeting assembled,	
ENACTS AS	S FOLLOWS:	
lying Distri hereto B.C.I	hat portion of road (shown as Walkway) dedicated by Plan LMP54473 between Lots 30 and 31, District Lot 166, Group 2, New Westminster ict, shown outlined in heavy black line on a Reference Plan attached to, duly signed by the Mayor and Clerk, prepared by Christopher J. James, L.S. on the 30th day of October, 2003, called Parcel A and containing 74 metres and called Parcel B, containing 75 square metres.	
	(Portions of walkway)	
is her	reby stopped up and closed to traffic.	
	By-law may be cited as "Stop Up and Close of Walkway in the 14200 Block venue By-law, 2003, No. 15175".	k of
PASSED TH	IREE READINGS on the 17th day of November, 2003.	
	ERED AND FINALLY ADOPTED, signed by the Mayor and Clerk, and seporate Seal on the 12th day of January, 2004.	ealed
	MAYO)R
	CLER	ζ.
h:\by-laws\adopted\2004\ LN 6/21/11 3:48 PM	clk15175.blw.doc	

REFERENCE PLAN TO ACCOMPANY CITY OF SURREY ROAD CLOSING BYLAW 15/75 OVER PORTIONS OF DISTRICT LOT 166, GROUP 2, N.W.D., SHOWN DEDICATED ROAD PLAN LMP54473

PURSUANT TO SECTION 120 OF THE LAND TITLE ACT. B.C.G.S. 92G.006



INTEGRATED SURVEY AREA NO. 1 (SURREY)

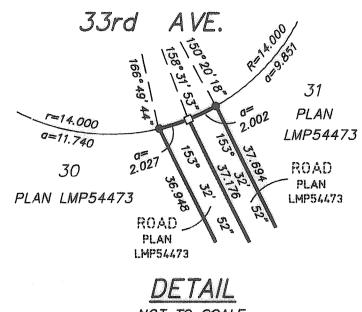
THIS PLAN SHOWS GROUND LEVEL MEASURED DISTANCES PRIOR TO COMPUTATION OF U.T.M. CO-ORDINATES, MULTIPLY BY COMBINED FACTOR 0.9995992

GRID BEARINGS ARE DERIVED FROM OBSERVATIONS BETWEEN OCM 5432 AND OCM 5433 NAD 83 (CSRS)

ALL DISTANCES ARE IN METRES

LEGEND

- DENOTES CONTROL MONUMENT FOUND
- DENOTES OLD IRON POST FOUND
- DENOTES OLD LEAD PLUG FOUND
- DENOTES IRON POST SET
- DENOTES LEAD PLUG SET
- m2 DENOTES SQUARE METRES



NOT TO SCALE

CITY OF SURREY AUTHORIZED SIGNATORY (Print name clearly near signature) AUTHORIZED SIGNATORY (Print name clearly near signature) WITNESS TO BOTH SIGNATURES (Print name clearly near signature) ADDRESS OF WITNESS

OCCUPATION OF WITNESS

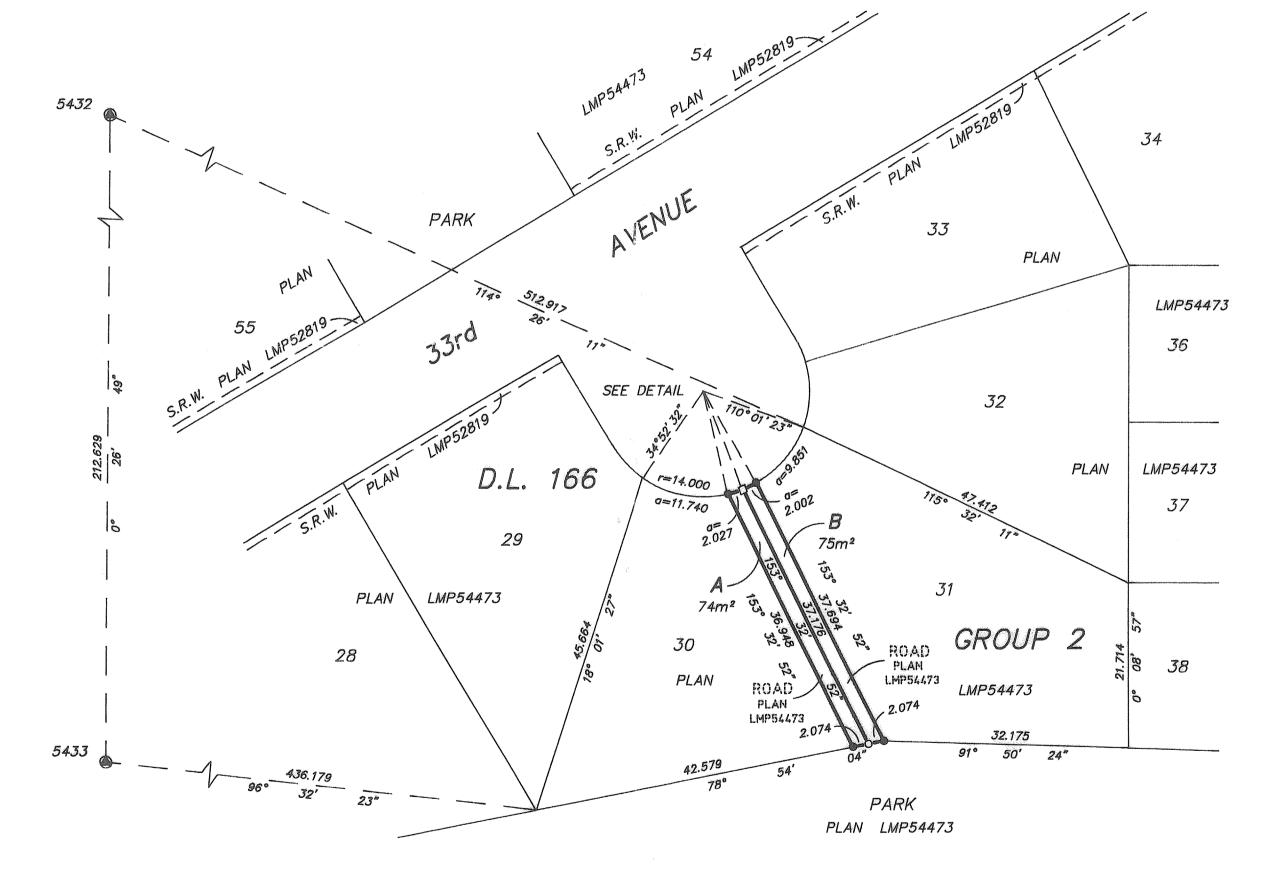
PLAN BCP____

NEW WESTMINSTER, B.C.

THIS _____ DAY OF ____

DEPOSITED IN THE LAND TITLE OFFICE AT

DEPUTY REGISTRAR



I, CHRISTOPHER J. JAMES, A BRITISH COLUMBIA LAND SURVEYOR OF SURREY IN BRITISH COLUMBIA, CERTIFY THAT I WAS PRESENT AT AND PERSONALLY SUPERINTENDED THE SURVEY REPRESENTED BY THIS PLAN AND THAT THE SURVEY AND PLAN ARE CORRECT. THE FIELD SURVEY WAS COMPLETED ON THE 30th DAY OF OCTOBER, 2003.

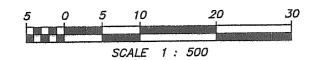
THE PLAN WAS COMPLETED AND CHECKED, AND THE CHECKLIST FILED UNDER #7592, ON THE 30th DAY OF OCTOBER, 2003.

B.C.L.S.

CHRISTOPHER J. JAMES B.C. LAND SURVEYOR 2822 - GORDON AVENUE, SURREY, B.C. VAA 3J4 TELEPHONE: 604 535-3261 FAX: 604 535-4132 FILE: 3252-1

REFERENCE PLAN TO ACCOMPANY
CITY OF SURREY ROAD CLOSING BYLAW_15/15
OVER PORTIONS OF DISTRICT LOT 166, GROUP 2,
N.W.D., SHOWN DEDICATED ROAD PLAN LMP54473

PURSUANT TO SECTION 120 OF THE LAND TITLE ACT. B.C.G.S. 92G.006



INTEGRATED SURVEY AREA NO. 1 (SURREY)

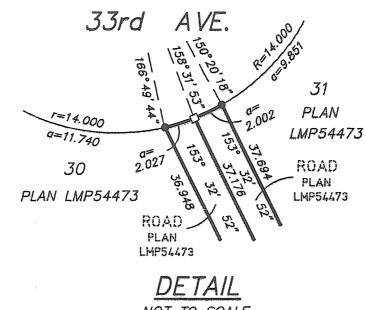
THIS PLAN SHOWS GROUND LEVEL MEASURED DISTANCES PRIOR TO COMPUTATION OF U.T.M. CO-ORDINATES, MULTIPLY BY COMBINED FACTOR 0.9995992

GRID BEARINGS ARE DERIVED FROM OBSERVATIONS BETWEEN OCM 5432 AND OCM 5433 NAD 83 (CSRS)

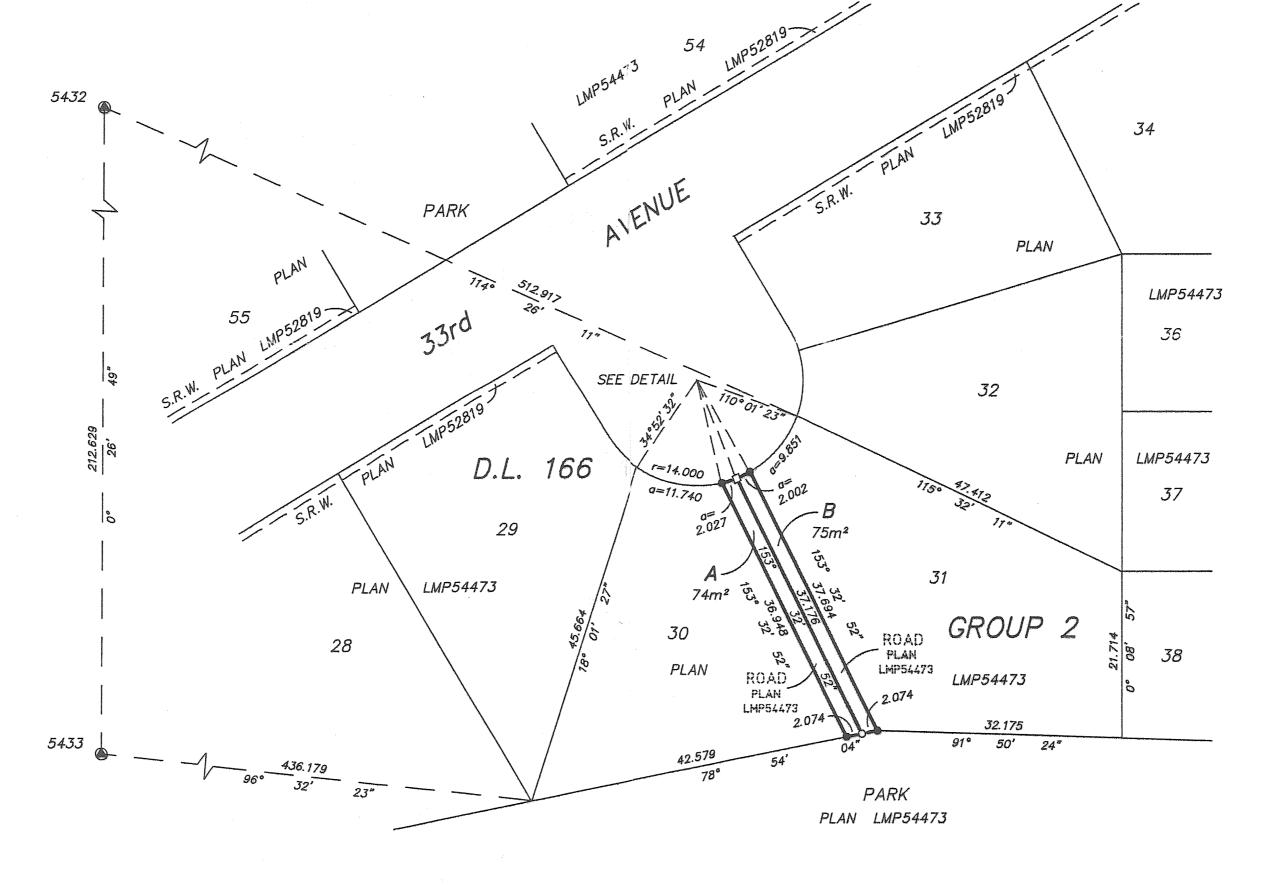
ALL DISTANCES ARE IN METRES

LEGEND

- DENOTES CONTROL MONUMENT FOUND
- DENOTES OLD IRON POST FOUND
- DENOTES OLD LEAD PLUG FOUND
- O DENOTES IRON POST SET
- DENOTES LEAD PLUG SET
- m² DENOTES SQUARE METRES



NOT TO SCALE



I, CHRISTOPHER J. JAMES, A BRITISH COLUMBIA LAND SURVEYOR OF SURREY IN BRITISH COLUMBIA, CERTIFY THAT I WAS PRESENT AT AND PERSONALLY SUPERINTENDED THE SURVEY REPRESENTED BY THIS PLAN AND THAT THE SURVEY AND PLAN ARE CORRECT. THE FIELD SURVEY WAS COMPLETED ON THE 30th DAY OF OCTOBER, 2003.

THE PLAN WAS COMPLETED AND CHECKED, AND THE CHECKLIST

FILED UNDER #7592, ON THE 30th DAY OF OCTOBER, 2003.

B.C.L.S.

CHRISTOPHER J. JAMES B.C. LAND SURVEYOR 2822 — GORDON AVENUE, SURREY, B.C. V4A 3J4 TELEPHONE: 604 535—3261 FAX: 604 535—4132 FILE: 3252—1

THIS PLAN LIES WITHIN THE GREATER VANCOUVER REGIONAL DISTRICT

PLAN BCP 92 10

DEPUTY REGISTRAR

CITY OF SURREY

AUTHORIZED SIGNATORY
(Print name clearly near signature)
D.W. M. CALLUM, MAYOR

AUTHORIZED SIGNATORY
(Print name clearly near signature)

AAKGAGT JANES, CITY CLEAK

SWAM POLMEN
WITNESS TO BOTH SIGNATURES CITY CLERK
(Print name clearly near signature)

14245-56 Ave., Surry, B.C. ADDRESS OF WITNESS

Assistant City Clenk

