

City of Surrey PLANNING & DEVELOPMENT REPORT Application No.: 7921-0209-00

Planning Report Date: July 25, 2022

PROPOSAL:

• OCP Amendment for a portion from Urban to Multiple Residential

• **Rezoning** a portion of the site from RF to CD

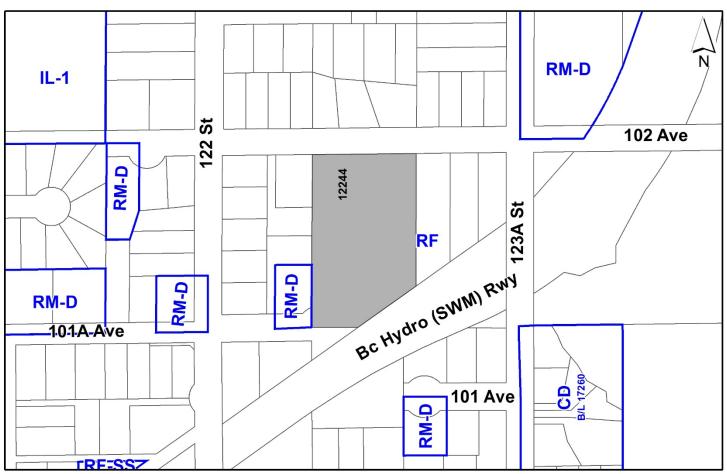
• Development Permit

• Development Variance Permit

to permit the development of 18 townhouse units and 1 single-family lot, plus 1 lot for riparian protection.

LOCATION: 12244 - 102 Avenue

ZONING: RF
OCP DESIGNATION: Urban



RECOMMENDATION SUMMARY

- By-law Introduction and set date for Public Hearing for:
 - o OCP Amendment for a portion of the site; and
 - o Rezoning for a portion of the site.
- Approval to draft Development Permit for Form and Character, Sensitive Ecosystems and Hazard Lands.
- Approval for Development Variance Permit to proceed to Public Notification.

DEVIATION FROM PLANS, POLICIES OR REGULATIONS

- Proposing an OCP Amendment to redesignate the townhouse portion of the proposed site (proposed Lot 1/Block A) from Urban to Multiple Residential.
- Proposing to reduce the minimum streamside setback area for a Class B stream from 15 metres to 10 metres, as measured from top-of-bank in Part 7A of the Zoning By-law.

RATIONALE OF RECOMMENDATION

- The proposal complies with the General Urban designation in the Metro Vancouver Regional Growth Strategy (RGS).
- The proposal partially complies with the Urban designation in the Official Community Plan (OCP). An amendment for the townhouse portion of the development (proposed Lot 1/Block A) is proposed from Urban to Multiple Residential.
- The subject site is heavily encumbered by both a Class B watercourse that traverses the centre of the site from north to south, and a Fortis Gas right-of-way that traverses the eastern portion of the site, also from north to south.
- The proposed townhouse development and single family residential lot represent a clustering form of development with dwelling units clustered within the developable portions of the site.
- The proposed OCP Amendment to Multiple Residential for the townhouse portion of the proposed project results from the way density is calculated in both the OCP and Zoning By-law No. 12000, which excludes both the riparian area and Fortis Gas ROW from density calculations.
- The applicant is proposing conveyance of the riparian area (proposed Lot 2) to the City without compensation, ensuring appropriate stewardship and maintenance of this area in perpetuity, and will also rehabilitate this area through a P-15 agreement with the City.
- The unit density of the development, when calculated on a gross site basis (including the riparian area and Fortis Gas ROW) is 8.8 units per acre (21 units per hectare), which is well below the 15 units per acre permitted under the Urban OCP designation for an unencumbered site.

- The proposal partially complies with the Development Permit requirements in the OCP for Sensitive Ecosystems (Streamside Areas).
- The proposal complies with the Development Permit requirements in the OCP for Hazard Lands (Steep Slopes).
- The proposal complies with the Development Permit requirements in the OCP for Form and Character.
- The applicant will provide a density bonus amenity contribution consistent with the Tier 2 Capital Projects Community Amenity Contributions (CACs), in support of the requested increased density.
- The proposed townhouse units will provide an alternative form of housing in this neighbourhood at a more affordable price point than single family residential homes.
- The proposed architectural design of the project is intended to complement the existing
 residential character with pitched roof units, and a quality material palette. Proposed
 setbacks, respond to the encumbrances on the site while still accommodating a street
 interface that will achieve a positive urban experience between the proposed building and the
 public realm.
- All the proposed townhouse units feature double side-by-side garages. No tandem garages are proposed.
- Additional open space within the Fortis Gas ROW can provide additional passive outdoor space for the proposed townhouse component of the project.
- The applicant's Qualified Environmental Professional (QEP) advises that the watercourse is presently of relatively low value as habitat for fish. The proposed restoration and mitigation of the streamside protection area through the removal of invasive species and replanting of native and non-invasive trees and shrubs will enhance the habitat value. The streamside protection area will be delineated with a permanent fence.

RECOMMENDATION

The Planning & Development Department recommends that:

- 1. A By-law be introduced to amend the OCP Figure 3: General Land Use Designations for the portion of the subject site as shown as Block A on the attached Survey Plan (Appendix I) site from Urban to Multiple Residential and a date for Public Hearing be set.
- 2. Council determine the opportunities for consultation with persons, organizations and authorities that are considered to be affected by the proposed amendment to the Official Community Plan, as described in the Report, to be appropriate to meet the requirement of Section 475 of the Local Government Act.
- 3. A By-law be introduced to rezone a portion of the subject site as shown as Block A on the attached Survey Plan (Appendix I) from "Single Family Residential Zone (RF)" to "Comprehensive Development Zone (CD)" (based on "Multiple Residential 15 Zone (RM-15)" and a date be set for Public Hearing.
- 4. Council authorize staff to draft Development Permit No. 7921-0209-00 generally in accordance with the attached drawings (Appendix I) and the finalized Ecosystem Development Plan and Geotechnical Report.
- 5. Council approve Development Variance Permit No. 7921-0209-00 (Appendix VIII) varying the following, to proceed to Public Notification:
 - to reduce the minimum setback distance for a Class B (yellow-coded) Stream from 15 metres to 10 metres as measured from the top-of-bank.
- 6. Council instruct staff to resolve the following issues prior to final adoption:
 - (a) ensure that all engineering requirements and issues including restrictive covenants, dedications, and rights-of-way where necessary, are addressed to the satisfaction of the General Manager, Engineering;
 - (b) submission of a subdivision layout to the satisfaction of the Approving Officer;
 - (c) Approval from FortisBC;
 - (d) Approval from BC Hydro regarding the proposed location of the Pad Mounted Transformer (PMT) box;
 - (e) Approval from the Ministry of Forests, Lands and Natural Resource Operations under the <u>Water Sustainability Act (WSA)</u> and <u>Riparian Areas Protection Regulation (RAPR)</u>;
 - (f) resolution of all urban design issues to the satisfaction of the Planning and Development Department including working with staff and FortisBC to design the right-of-way area as passive outdoor space with appropriate landscape treatments;
 - (g) submission of a finalized grading plan to the satisfaction of City staff and improvement of the on-site grading to follow the natural topography of the site;

- (h) submission of a finalized emergency access site plan to demonstrate compliance to BCBC and Surrey Fire Service requirements;
- (i) submission of a finalized landscaping plan and landscaping cost estimate to the specifications and satisfaction of the Planning and Development Department;
- (j) submission of a finalized tree survey and a statement regarding tree preservation to the satisfaction of the City Landscape Architect;
- (k) the applicant satisfy the deficiency in tree replacement on the site, to the satisfaction of the Planning and Development Department;
- (l) submission of a finalized Ecosystem Development Plan, Detailed Planting Plan, and Impact Mitigation Plan to the satisfaction of City staff;
- (m) the applicant satisfy the requirements for a P-15 agreement;
- (n) conveyance of the riparian areas (proposed Lot 2) to the City without compensation;
- (o) submission of a finalized Geotechnical Report;
- (p) registration of a Section 219 Restrictive Covenant that requires the owner to develop the site in accordance with the conditions in the geotechnical report;
- (q) the applicant provide a density bonus amenity contribution consistent with the Tier 2 Capital Projects CACs in support of the requested increased density, to the satisfaction of the General Manager, Planning and Development Department; and
- (r) registration of a Section 219 Restrictive Covenant to adequately address the City's needs with respect to public art, to the satisfaction of the General Manager Parks, Recreation and Culture and with respect to the City's Affordable Housing Strategy and Tier 1 Capital Project CACs, to the satisfaction of the General Manager, Planning & Development Services.

SITE CONTEXT & BACKGROUND

Direction	Existing Use	OCP/NCP	Existing Zone
		Designation	
Subject Site	Vacant lot, including a	Urban	RF
	Class B Watercourse		
	and a Fortis Gas ROW		
North (Across 102 Avenue):	Single-family residential	Urban	RF
	and Fortis Gas ROW		

Direction	Existing Use	OCP/NCP	Existing Zone
		Designation	
East:	Single-family	Urban	RF
	residential, BC Hydro		
	Railway and Robson		
	Ravine		
South:	BC Hydro Railway	Urban	RF
West:	Single-family and	Urban	RF and RM-D
	Duplex residential lots		

Context & Background

- The subject site is located just outside the South Westminster NCP area and is approximately 3,869 square metres in size. The lot is currently vacant.
- There is a Class B stream that traverses the centre of the property from north to south, and an 18-metre wide Fortis Gas ROW along the site's eastern property line. South of the site is the BC Hydro Newton Railway.
- The subject site is designated 'Urban' in the Official Community Plan (OCP), which permits a density of 20 units per acre (upa), when community amenities are provided.
- The site is currently zoned 'Single Family Residential (RF) Zone'.
- The applicant proposes to rezone to rezone a portion of the site, shown as Block A on the Survey Plan (Appendix I), to 'Comprehensive Development Zone (CD)' (based on 'Multiple Residential 15 Zone (RM-15)'), to construct an 18-unit townhouse project, and amend the OCP from Urban to Multiple Residential for this same portion. Block B as shown in Appendix I will maintain the existing RF zoning and be conveyed to the City as open space for streamside protection. Block C will maintain the existing RF Zone and be redeveloped as a single-family residential lot.

DEVELOPMENT PROPOSAL

Planning Considerations

• The applicant is proposing rezoning of Block A from RF to CD (based on RM-15), an OCP amendment from Urban to Multiple Residential for Block A, Development Permits for Form and Character, Sensitive Ecosystems (Streamside Areas) and Hazard Lands (Steep Slopes), and a Development Variance Permit for streamside area setbacks to facilitate the development of 18 townhouses and 1 single-family lot.

Development details are provided in the following table:

	Proposed
Lot Area	
Gross Site Area:	8,681 sq. m
Road Dedication:	571 sq. m
Undevelopable Area	
(Riparian Area and	
Fortis Gas ROW Area):	3,488 sq. m + 1,914 sq. m = 5,402 sq. m
Net Site Area (Townhouse	
Developable Site Area	
and Single Family Lot):	2,706 sq.m + 571 sq. m
Number of Lots:	3
Building Height:	11.5 m (Townhouses)
	9.0 m (Single Family Dwelling)
Unit Density (Net):	66.5 uph/27 upa (townhouse site)
Townhouse Residential Units:	
3-Bedroom:	18
Total:	18

Referrals

Engineering: The Engineering Department has no objection to the project

subject to the completion of Engineering servicing requirements as

outlined in Appendix II.

School District: The School District has advised that there will be approximately 9

school-age children generated by this development, of which the

School District has provided the following expected student

enrollment.

5 Elementary students at Prince Charles Elementary School

2 Secondary students at L.A Matheson Secondary School

(Appendix III)

Note that the number of school-age children is greater than the expected enrollment due to students attending private schools,

home school or different school districts.

Application No.: 7921-0209-00

Page 8

Parks, Recreation & Culture:

Parks accepts the voluntary conveyance of the streamside protection area as a lot, without compensation, for conservation purposes under the maximum safeguarding provision of DP₃.

A P-15 agreement is required for monitoring and maintenance of replanting in the conveyed riparian area. A detailed planting plan is required for review and approval by Parks.

Parks recommends that the applicant ensure CPTED principles such as unit orientation, clear site lines, active rooms and windows facing the riparian parkland are applied.

Permanent, permeable riparian protection fencing is required along the shared property line with parkland.

The closest active park is Robson Park and is approximately 1.3 km away, and the closest natural area is Robson Ravine and is approximately 150 metres away. A natural riparian area will be preserved on the site and conveyed to the City for protection in perpetuity.

Surrey Fire Department:

Surrey Fire Service (SFS) notes that, prior to DP issuance, further review is required for compliance to BC Building Code Subsection 3.2.5., including that the applicant is to ensure that access to units 9 through 11 complies with emergency access requirements of the BC Building Code.

FortisBC:

FortisBC has indicated that the proposed development is acceptable, subject to specific conditions resolved prior to Final Approval.

Transportation Considerations

- The applicant is required to provide dedications for 102 Avenue and 101A Avenue (local roads), including a cul-de-sac on 101A Avenue, as noted in the Engineering Requirements (Appendix II).
- There is one (1) proposed vehicular access to the townhouse portion of the site, from 102 Avenue. The proposed single-family lot will be accessed via 101A Avenue.

Natural Area Considerations

• The applicant has volunteered to convey to the City, without compensation 3,488 square metres of riparian area, shown as proposed Lot 2 on the Subdivision Layout (Appendix I), to the City as open space as part of the Sensitive Ecosystem (Streamside Areas) Development Permit. The City will ensure the long term stewardship and maintenance of the riparian area.

Sustainability Considerations

• The applicant has met all of the typical sustainable development criteria, as indicated in the Sustainable Development Checklist.

POLICY & BY-LAW CONSIDERATIONS

Regional Growth Strategy

• The subject site is designated 'General Urban' in Metro Vancouver's Regional Growth Strategy (RGS). The proposed development complies with the RGS.

Official Community Plan

<u>Land Use Designation</u>

• The subject side is designated 'Urban' in the Official Community Plan (OCP). The proposed single family residential lot (Lot 3) and riparian area lot (Lot 2) comply with the OCP. An OCP Amendment is required to redesignate the Townhouse portion of the site (Block A/Lot 1) to Multiple Residential.

Amendment Rationale

- The townhouse portion of the site is encumbered by a Fortis Gas right-of-way (ROW), which in the OCP and Zoning By-law (No. 12000) is excluded from density calculations. When calculated with the right-of-way area included the unit density is 39 units per hectare (15.8 upa), which is compatible with the 15 upa density permitted under the Urban OCP designation for unencumbered sites, and less than the 20 upa density permitted under the Urban OCP designation for unencumbered sites where community amenities are provided.
- The applicant is proposing conveyance of the riparian area (proposed Lot 2) to the City without compensation, ensuring appropriate stewardship and maintenance of this area in perpetuity, and will also rehabilitate this area through a P-15 agreement with the City.
- The applicant will provide a density bonus amenity contribution consistent with the Tier 2 Capital Projects Community Amenity Contributions (CACs), in support of the requested increased density.
- The proposed townhouse units will provide an alternative form of housing in this neighbourhood at a more affordable price point than single family residential homes.
- The proposed architectural design of the project is intended to complement the existing residential character with pitched roof units, and a quality material palette. Proposed setbacks respond to the encumbrances on the site while still accommodating a street interface that will achieve a positive urban experience between the proposed building and the public realm.
- Additional open space within the Fortis Gas ROW can provide additional passive outdoor space for the proposed townhouse component of the project.

Public Consultation for Proposed OCP Amendment

Pursuant to Section 475 of the Local Government Act, it was determined that it was not
necessary to consult with any persons, organizations, or authorities with respect to the
proposed OCP amendment, other than those contacted as part of the pre-notification process.

OCP Themes/Policies

- The proposal is consistent with the following OCP Themes/Policies:
 - Policy A1.1 Support compact and efficient land development that is consistent with the *Metro Vancouver Regional Growth Strategy* (RGS). Policy A3 – Encourage the development of urban neighbourhoods to utilize existing infrastructure and amenities and enhance existing neighbourhood character and viability.
 - Policy A₃ Permit gradual and sensitive residential infill within existing neighbourhoods in order to support transit improvements, utilize existing transportation infrastructure and implement improvements to the public realm.
 - Policy A₃ Require redevelopment and infill development to contribute to neighbourhood connectivity and walkability.

Zoning By-law

- The applicant proposes to rezone a portion of the subject site (Block A) from "Single Family Residential Zone (RF)" to "Comprehensive Development Zone (CD)" based on "Multiple Residential 15 Zone (RM-15)".
- Blocks B and C (Appendix I) will remain under the existing RF Zoning. Block B encompasses the open space lot that will be conveyed to the City for riparian area protection and Block C will be redeveloped as a single-family lot (with future dwelling).

Block C

• The table below provides an analysis of Block C/proposed Lot 3 (single family residential lot) in relation to the requirements of the Zoning By-law, including the "Single Family Residential Zone (RF)" and parking requirements.

RF Zone (Part 16)	Permitted and/or Required	Proposed
Unit Density:	14.8 uph	14.8 uph
Lot Coverage:	40%	40%
Yards and Setbacks		
North (Front):	7.5 m	7.5 m
East (Side):	1.8 m	1.8 m
South (Rear):	7.5 m	7.5 m
West (Side):	1.8 m	1.8 m
Height of Buildings		
Principal buildings:	9 m	9 m

RF Zone (Part 16)	Permitted and/or Required	Proposed
Amenity building:	4 m	4 m
Lot Size		
Lot Size:	560 sq. m	570 sq m
Lot Width:	15 m	15 m
Lot Depth:	28 m	46 m
Parking (Part 5)	Required	Proposed
Number of Stalls		
Residential:	3	3

• The proposed single family residential lot (Lot 3) complies with all requirements in the Single Family Residential Zone (RF).

Block A

- The applicant is proposing a "Comprehensive Development Zone (CD)" to accommodate a proposed townhouse development on Block A of the subject site. The proposed CD By-law for the proposed development site identifies the uses, densities and setbacks proposed. The CD By-law will have provisions based on the "Multiple Residential 15 Zone (RM-15)".
- A comparison of the density, lot coverage, setbacks, building height and permitted uses in the RM-15 Zone and the proposed CD By-law is illustrated in the following table:

Zoning	RM-15 Zone (Part 21)		Proposed CD Zone			
Unit Density:	37 uph		66.5 uph			
Floor Area Ratio:	0.70		0.85			
Lot Coverage:	45%		45%			
Yards and Setbacks						
North (Front):	7.5 m		1.5 m			
East (Side):	7.5 m		18 m			
South (Rear):	7.5 m		4.5 m			
West (Side):	7.5 m		4.5 m			
Principal Building Height:						
Principal buildings:	11 m		11.5 m			
Amenity building:	11 m		11.5 m			
Permitted Uses:	Ground-oriented residential buildingsChild Care Centres		Ground-oriented residential buildingsChild Care Centres			
Amenity Space						
Indoor Amenity:	3 sq. m. per ur	nit.	3 sq. m. per unit.			
Outdoor Amenity:	3 sq. m per unit		3 sq. m per unit			
Parking (Part 5)			Proposed			
Number of Stalls						
Residential:	36		36			
Residential Visitor:	4		4			

Application No.: 7921-0209-00 Page 12

Total:	40	40
Tandem (%):		О
Bicycle Spaces		
Residential Visitor:	6	6

- The proposed CD Bylaw will incorporate similar uses as the RM-15 Zone.
- The proposed density is increased to 66.5 units per hectare (27 upa) and 0.85 FAR, which exceed the maximum 37 uph and 0.70 FAR permitted in the RM-15 Zone. The increased density allocation responds to the encumbrance of the FortisBC right-of-way, which is excluded from density calculations. When calculated with the right-of-way area included, the unit density is 39 units per hectare (15.8 upa), which is compatible with the 15 upa density permitted under the Urban OCP designation for unencumbered sites, and less than the 20 upa density permitted under the Urban OCP designation for unencumbered sites where community amenities are provided.
- The RM-15 Zone setbacks of 7.5 metres from all lots lines. Setbacks have been adjusted in the proposed CD By-law to facilitate the clustering of units within the developable portion of the site. The west side yard has been reduced to 4.5 metres adjacent the proposed riparian area lot and the rear yard setback has also been reduced to 4.5 metres to accommodate the required outdoor amenity area at the south end of the site. The north yard setback (along 102 Avenue) has been reduced to a minimum of 1.5 metres, but this is measured to pinch point conditions at the side of units 1 and 7, which are on an angle to the street. The east yard setback has been increased to 18 metres to accommodate the FortisBC right-of-way, which will also provide passive outdoor space for the townhouse project.
- Building height is 0.5 metres taller than the RM-15 Zone permits (11 metres) to accommodate the proposed roof design.
- The CD Zone will require that all townhouse units provide double side-by-side garages, no tandem garages are permitted.

Streamside Setback Variance

- The applicant is requesting the following streamside setback variance to Part 7A Streamside Protection of the Zoning By-law No. 12000:
 - Proposing to reduce the minimum streamside setback area for a Class B stream from
 metres to 10 metres, as measured from top-of-bank in Part 7A of the Zoning By-law.

Streamside (Part 7A)	Required	Proposed
Streamside Setbacks		
Class B (yellow-coded) Stream:	15 m	10 M

• The applicant has submitted a Riparian Areas Protection Regulation (RAPR) report confirming the streamside protection and enhancement area (SPEA) and recommended setback under RAPR. The RAPR setback is 10 metres, which is equal to the 10 metre setback being proposed, with mitigation proposed.

- As per the Ecosystem Development Plan (EDP), the variance is being sought as the property is heavily encumbered by non-environmental infrastructure (Fortis Gas ROW). The QEP further states that the watercourse on the property is currently of relatively low value to fish and/or wildlife, and that the proposed habitat rehabilitation will enhance habitat values for fish over the existing condition.
- The EDP states that the proposed Streamside Protection Environmental Area (SPEA) is adequate to protect fish as it respects the standards of the RAPR. Staff note confirmation (determination) from RAPR as to the SPEA width for this watercourse remains outstanding at this time.
- The QEP advises that the existing roadside ditch located within the south side of the 102 Avenue right of way is not a stream. The application proposes infilling of the ditch to accommodate frontage upgrades forming part of the future Servicing Agreement. Staff have advised that a Water Sustainability Act (WSA) determination is to be submitted to confirm the ditch does not meet the WSA definition of a stream and can be infilled. At the time of writing of this report, a WSA determination has been submitted by the QEP but a response from WSA has not been received.
- As compensation for the proposed variance to reduce the setback to the Class B stream, the applicant has proposed to remediate and enhance the west side of the watercourse through a P-15 agreement. The proposed remediation includes removal of invasive species (Himalayan Blackberry and Japanese Knotwood), removal of garbage and debris, and infill planting of native plant species. The final compensation, replanting and mitigation requirements will be confirmed and resolved prior to Final Adoption and will form part of the P-15 agreement.

Lot Grading and Building Scheme

- A preliminary Lot Grading Plan, submitted by Hub Engineering Inc., dated June 20, 2022, has been submitted. The applicant does propose an in-ground basement for the proposed single family lot. The feasibility of in-ground basements for all lots will be confirmed once the City's Engineering Department has reviewed and accepted the applicant's final engineering drawings.
- The applicant retained Simplex Consultants Ltd. to recommend a set of Building Design Guidelines (Appendix VI) for the single-family lot that will ensure that the future house design is complements and enhances the neighbourhood character.

Capital Projects Community Amenity Contributions (CACs)

- On December 16, 2019, Council approved the City's Community Amenity Contribution and Density Bonus Program Update (Corporate Report No. R224; 2019). The intent of that report was to introduce a new City-wide Community Amenity Contribution (CAC) and updated Density Bonus Policy to offset the impacts of growth from development and to provide additional funding for community capital projects identified in the City's Annual Five-Year Capital Financial Plan.
- The proposed development will be subject to the Tier 1 Capital Plan Project CACs. The contribution will be payable at the rate applicable at the time of Building Permit. The current rate is \$4,000 per new unit.

• The applicant will be required to provide the per unit flat rate for the proposed townhouse density that is greater than currently permitted under the OCP designation (15 upa). The contribution will be payable at the rate applicable at the time of Rezoning Final Adoption. At present, the current rate is \$15,000 per dwelling unit.

Affordable Housing Strategy

- On April 9, 2018, Council approved the City's Affordable Housing Strategy (Corporate Report No. Ro66; 2018) requiring that all new rezoning applications for residential development contribute \$1,000 per new unit to support the development of new affordable housing. The funds collected through the Affordable Housing Contribution will be used to purchase land for new affordable rental housing projects.
- The applicant will be required to register a Section 219 Restrictive Covenant to address the City's needs with respect to the City's Affordable Housing Strategy and the required contribution will be collected at Building Permit.

Public Art Policy

• The applicant will be required to provide public art or register a Restrictive Covenant agreeing to provide cash-in-lieu, at a rate of 0.5% of construction value, to adequately address the City's needs with respect to public art, in accordance with the City's Public Art Policy requirements. The applicant will be required to resolve this requirement prior to consideration of Final Adoption.

PUBLIC ENGAGEMENT

• Pre-notification letters were sent on June 23, 2022, and the Development Proposal Signs were installed on June 29, 2022. Staff received 13 responses from neighbouring residents (staff comments in italics):

Concerns reading the townhouse form and proposed number of units
Residents expressed concern with the proposed form (townhouses) and the number of
proposed units. The surrounding neighbourhood is a stable single-family residential area and
residents were concerned the proposal is not of an appropriate scale for the neighbourhood.

When calculated with the right-of-way area included the unit density is 39 units per hectare (15.8 upa), which is compatible with the 15 upa density permitted under the Urban OCP designation for unencumbered sites, and less than the 20 upa density permitted under the Urban OCP designation for unencumbered sites where community amenities are provided. The proposed townhouse units will provide an alternative form of housing in this neighbourhood at a more affordable price point than single family residential homes.

Traffic/parking

Area residents sited existing parking and traffic challenges in the neighbourhood, and the concern that the proposed 18 townhouse units and 1 single family lot will exasperate the existing conditions.

The Zoning Bylaw requires 40 parking stalls to be provided for the townhouse portion of the site, 36 for residents (2 parking stalls per townhouse unit) and 4 visitor parking stalls (0.2 stalls per townhouse unit). The proposed townhouse project complies with this requirement and all proposed garages are double side-by-side, no tandem garages. For the proposed single family residential lot, 3 off-street parking stalls are to be provided on the future property. The proposed lot size will allow for 3 parking stalls to be accommodated within a garage and on the driveway.

Tree Removal / Streamside Setback Variance

Area residents expressed the concern with the proposed tree removals and loss of habitat for flora and fauna given the proposed reduction to the streamside area setback.

As per the Arborist Report, there are 59 protected trees on the site, including Alderwood and Cottonwood. 18 trees(including Alderwood and Cottonwood) are proposed to be removed as part of the subject application. Staff note that no trees within the proposed riparian area, to be conveyed to the City as parkland, are proposed for removal. The majority of tree removal is at the southwest of the site, to accommodate the future single family residential lot.

The applicant is proposing to convey the riparian area to the City, without compensation, to ensure the long term stewardship and maintenance of the environmental features. The applicant will enter into a P-15 agreement with the City for remediation of the riparian area following conveyance of the lands to the City, which will include planting of appropriate native and non-invasive species.

Public Information Meeting Request

• Staff suggested to the applicant the option of hosting a Public Information Meeting (PIM) to present the project to the neighbourhood and to respond to questions and concerns. The applicant declined to host a Public Information Meeting (PIM).

DEVELOPMENT PERMITS

Sensitive Ecosystems (Streamside Areas) Development Permit Requirement

- The subject property falls within the Sensitive Ecosystems Development Permit Area (DPA) for Streamside Areas in the OCP, given the location of an existing Class B (yellow-coded) watercourse which flows north/south through the middle of the site, and the existing Class C (green-coded) ditch within the south side of 102 Avenue. The Sensitive Ecosystems (Streamside Areas) Development Permit is required to protect aquatic and terrestrial ecosystems associated with streams from the impacts of development.
- In accordance with Part 7A Streamside Protection setbacks of the Zoning By-law, a Class B (yellow-coded) watercourse requires a minimum streamside setback of 15 metres, as measured from the top of bank the applicant is seeking a reduction to 10 metres on either side of the watercourse.
- The applicant's QEP has submitted a Riparian Area Protection Regulations (RAPR) report to the Province confirming the minimum required RAPR setback that is required, and that the proposed development conforms to this setback. Approval from the Ministry of Forests, Lands and Natural Resource Operations of this finding will be a condition of Final Adoption.

- The QEP advises that the watercourse is presently of relatively low value as habitat for fish, providing nutrients for downstream environments. It is also of low value to other forms of wildlife, due to the presence of the railway to the south.
- The proposed restoration and mitigation of the streamside protection area involves the removal of human-deposited debris and invasive species (Himalayan Blackberry and Japanese Knotweed) and replanting of native and non-invasive trees and shrubs. Proposed planting species include Big Leaf Maple, Douglas Fir, Bitter Cherry, Nootka Rose, Salmonberry, Vine Maple and Willow, subject to acceptance by Parks, Recreation and Culture staff.
- The QEP advises that the proposed restoration and mitigation will enhance the fish habitat value over the existing condition and increase the functionality and diversity of the riparian habitat. The streamside protection area will be delineated with a permanent fence.
- The riparian area (Block B) (Appendix I) is proposed to be conveyed to the City as a lot (proposed Lot 2) for conservation purposes as a condition of rezoning approval, in compliance with the OCP.
- An Ecosystem Development Plan, prepared by Remi Masson *R.P. Bio.*, of Redcedar Environmental and dated June 29, 2022, was reviewed by staff and found to be generally acceptable, with some modifications to content and format of the report still required (Appendix V). The finalized report and recommendations will be incorporated into the Development Permit.
- The applicant will be required to submit the EDP for peer review by an independent QEP.
- The applicant is required to enter into a P-15 agreement with the City for the proposed remediation to the riparian area. A detailed Planting Plan which demonstrates the expected areas for planting or zones of planting including general spacing of plants and trees is required to be submitted to the City as a condition of final approval.
- The QEP advises that the existing roadside ditch located within the south side of the 102 Avenue right of way is not a stream, noting that there are no natural streams or stormwater leads feeding into this ditch. At the time of writing of this report, a WSA determination has been submitted by the QEP to the Province but a response from WSA has not been received, this will be a condition of Final Adoption.

Hazard Lands (Steep Slope) Development Permit Requirement

- The subject property falls within the Hazard Lands (Steep Slope) Development Permit Area (DPA) in the OCP. The Hazard Land (Steep Slope) Development Permit is required to protect developments from hazardous conditions.
- The site topography slopes down from south to north. The slope in the south and north halves are approximately 16% and 11% respectively, and the overall grade drop across the site diagonally is 15 metres, from 29 metres (north) to 49 metres (south).

- A geotechnical report, prepared by Tegbir S. Bajwa, *P. Eng.*, of Able Geotechnical Ltd. and dated March 26, 2021, was peer reviewed by Qiyan (Rick) Jiang, *P. Eng.*, of Tetron Engineering Ltd. and found to be generally acceptable by the peer reviewer.
- The City's geotechnical staff recommend modifications to the content of the geotechnical report to ensure the report conforms to the OCP Development Permit guidelines for Hazard Lands. The finalized geotechnical report will be incorporated into the Development Permit. Staff note a slope stability analysis remains outstanding, including analysis of the overall slope of the site from south to north, as well as the bank slope east-west associated with the Class B watercourse. These will be conditions of Final Adoption.
- Registration of a Section 219 Restrictive Covenant that requires the owner to develop the site in accordance with the conditions in the geotechnical report is required as a condition of final adoption.
- At Building Permit stage, the Building Division will require Letters of Assurance from a geotechnical engineer to ensure that the building plans comply with the recommendations in the approved geotechnical report.

Form and Character Development Permit (Townhouses)

- The proposed development is subject to a Development Permit for Form and Character.
- The proposed development complies with the Form and Character Development Permit guidelines in the OCP.
- The applicant is proposing 18, 3-storey, 3-bedroom townhouse units, with garages accessed internally at grade.
- All of the proposed townhouse units include a second-floor deck, and access to ground-level outdoor space.
- The architectural expression features a broad range of high-quality materials including hardie board, hardie panel and brick in white and various shades of greys.
- The following urban design considerations are to be satisfactorily addressed by the applicant prior to Final Adoption of the Rezoning Bylaw:
 - Provide design detailing for street-facing units to reflect a front yard condition fronting the public road;
 - o Provide additional grading information and ensure units are designed to respond more naturally to the site's topography; and
 - o Floor slabs between units should be stepped if necessary to maintain a lower grade.
 - The design of the townhouse units should be refined further to provide a more visually balanced massing.

Landscaping

- Landscaping is provided in the front yards of the townhouse units and as part of the proposed outdoor amenity.
- Each individual unit will have direct access to the internal pedestrian walkways. These walkways connect the various townhouse buildings on-site and provide a linkage to 102 Avenue, the southerly located indoor amenity building and outdoor amenity space.
- Each unit will have a small yard with planting consisting of low-lying shrubs and groundcover.
- Four (4) trees are proposed fronting 102 Avenue, and additional trees are interspersed throughout the site adjacent to the internal pathways and the outdoor amenity space.
- A planting plan has not yet been prepared for the area of the site that is within the FortisBC ROW. City staff will continue to work with FortisBC and the applicant regarding the removal of overgrown vegetation (possibly invasive species) within the ROW area and replanting with grass and/or low-lying shrubs to provide passive outdoor space for the townhouse development.

Indoor Amenity

- A 2-storey indoor amenity building is proposed at the south of Building 3, at the southernmost portion of the site.
- As per the Zoning Bylaw, 54 square metres of indoor amenity is required for the proposed 18 townhouse units. The proposal exceeds the Zoning Bylaw requirement by providing 97 square metres of indoor amenity.
- The indoor amenity building includes a kitchen and an accessible washroom on the first floor, and flexible meeting and social gathering spaces on each floor. The amenity building has direct access to the adjacent outdoor patio space.

Outdoor Amenity

- The outdoor amenity area is proposed at the south portion of the site, adjacent to the indoor amenity building.
- As per the Zoning Bylaw, 54 square metres of outdoor amenity is required for the proposed 18 townhouse units. The proposal exceeds the Zoning Bylaw requirement and provides 189 square metres of outdoor amenity, with a minimum of 54 square metres being outside the setback area.
- The outdoor amenity area includes an outdoor patio/seating area adjacent to the amenity building, and an outdoor play area consisting of low climbing structures. and surrounded by flowering dogwood trees.

• It is anticipated that the FortisBC ROW area east of the townhouses will also be used as passive outdoor recreational space for future residents of the development. City staff will continue to work with FortisBC and the applicant regarding the removal of overgrown vegetation (possibly invasive species) within the ROW area and replanting with grass or low-lying shrubs.

TREES

• Francis Klimo, ISA Certified Arborist of Klimo & Associates prepared an Arborist Assessment for the subject property. The table below provides a summary of the tree retention and removal by tree species:

Table 1: Summary of Tree Preservation by Tree Species:

Tree Species	Ex	isting	Remove	Retain			
Alder and Cottonwood Trees							
Cottonwood		7 4 3					
Deciduous Trees (excluding Alder and Cottonwood Trees)							
Bigleaf Maple		17	11	6			
Common Cherry		1	1	0			
	Conife	rous Trees					
Douglas Fir		16	3	13			
Western Red Cedar		25	3	22			
Total (excluding Alder and Cottonwood Trees)	59		18	41			
Additional Trees in the proposed Riparian Area							
Total Replacement Trees Proposed (excluding Boulevard Street Trees) 27, within the development site							
Total Retained and Replacement T	68 nt Trees (plus additional trees planted within Riparian Area)						
Contribution to the Green City Program \$2,750.00							

• The Arborist Assessment states that there are a total of 59 mature trees on the site, excluding Alder and Cottonwood trees. Seven (7) existing trees, approximately 10% of the total trees on the site, are Alder and Cottonwood trees. It was determined that 41 trees can be retained as part of this development proposal. The proposed tree retention was assessed taking into consideration the location of services, building footprints, road dedication and proposed lot grading.

- There will be additional protected trees planted within the riparian area as part of the future P-15 agreement. The trees within the riparian area will be retained, except where removal is required due to hazardous conditions. This will be determined at a later time, in consultation with the Parks, Recreation and Culture Department.
- A detailed planting plan prepared by a Registered Professional Biologist (R.P. Bio.) and an associated P-15 agreement are required for the monitoring and maintenance of the proposed trees to be planted in the conveyed riparian area.
- For those trees that cannot be retained, the applicant will be required to plant trees on a 1 to 1 replacement ratio for Alder and Cottonwood trees, and a 2 to 1 replacement ratio for all other trees. This will require a total of 32 replacement trees on the site. The number of replacement trees is 27 trees at this time, although staff will continue to work with the applicant to increase the number of trees planted within the development.
- Since only 27 replacement trees can be accommodated on the site, the deficit of 5 replacement trees will require a cash-in-lieu payment of \$2,750.00, representing \$550 per tree (for applications received 2021 and after), to the Green City Program, in accordance with the City's Tree Protection By-law.
- In addition to the replacement trees, boulevard street trees may be planted on 102 Avenue. This will be determined by the Engineering Department during the servicing design review process.
- The new trees on the site will consist of a variety of trees including Lilac, Red Flowering Dogwood, Red Shine Maple and Bowhall Red Maple.

INFORMATION ATTACHED TO THIS REPORT

The following information is attached to this Report:

Appendix I. Survey Plan, Proposed Subdivision Layout, Site Plan, Building Elevations,

Landscape Plans and Perspective

Appendix II. Engineering Summary
Appendix III. School District Comments

Appendix IV. Summary of Tree Survey and Tree Preservation

Appendix V. EDP Site Plan, EDP Planting Plan Appendix VI. Building Design Guidelines Appendix VII. Proposed OCP Amendment Map

Appendix VIII. Development Variance Permit No. 7921-0209-00

approved by Ron Gill

Jeff Arason Acting General Manager Planning and Development

CA/cm

PRELIMINAR Appendix I SURVEY PLAN TO ACCOMPANY CITY OF SURREY BYLAW NO:

LOT 11 EXCEPT: RIGHT OF WAY OF THE VANCOUVER POWER CO. LTD.
SHOWN RED ON PLAN WITH FEE DEPOSITED 21786F,
BLOCK 3 SECTION 30 BLOCK 5 NORTH RANGE 2 WEST
NEW WESTMINSTER DISTRICT PLAN 454 DRAFT DATE: JULY 15, 2022 CIVIC ADDRESS: 12244 102 Avenue, Surrey, BC PJD. 011-565-781 SCALE 1 : 250 102 AVENUE 60 PLAN 51215 **♦**6**♦** ್ಯಂ 5ec 1 PLAN 19640 BLK. 59 PLAN 51215 BLOCK A 4617:1 Sq.m. (0.462 ha) REM 11 PLAN 454 58 PLAN 51215 BLOCK B 3488.2 Sq.m. (0.349 ha) BLOCK C 570.7 Squn. 57 PLAN 51215 FUTURE ROAD 265.3 Squn 1 PLAN REF. BCP15047 SEAL SEAL 101 AVENUE B PLAN 14699 ns are derived from FIELD SURVEY CERTIFIED CORRECT DATED THIS 27th DAY OF JUNE, 2022 __ BCLS

SUBDIVISION PLAN OF LOT 11
EXCEPT: RIGHT OF WAY OF THE VANCOUVER POWER CO. LTD.
SHOWN RED ON PLAN WITH FEE DEPOSITED 21786F,
BLOCK 3 SECTION 30 BLOCK 5 NORTH RANGE 2 WEST
NEW WESTMINSTER DISTRICT PLAN 454 PLAN EPP PRELIMINARY DRAFT DATE: JULY 15, 2022 Note: This plan shows one or more witness posts which are NOT set on the true corner(s). SCALE 1 : 250 25 0 5 10
ALL DISTANCES ARE IN METRES LEGEND

DE

DE

DE

DE

Vt DE

EX. DE

EX. DE

EX. DE

Coordinates a The intended plot size of this plan is 560mm in width and 864mm in height (D size) when plotted at a scale of 1:250. 102 AVENUE 84'34'27" 0.198 Disturbed 60 PLAN 51215 Ġ. **♦**6**♦** ge^c go 1 PLAN 19640 B Blik. 59 PLAN 51215 REM PLAN 45 58 PLAN 51215 89'44'41 8.657 344'44 STREET 123A 57 PLAN 51215 0=19.230 r=15.240 ROAD 265.3 Sq.m. 101 AVENUE NTEGRATED SURVEY AREA No. 1, SURREY
NAD 83 (CSRS) 40.0BC.LTMRD
Orid bearings are derived from RTK GNSS observations to
geodetic control manuments 5002 and 5328 and are referred
to the central meridian of UTM Zone 10 N. THIS PLAN LIES WITHIN THE METRO VANCOUVER REGIONAL DISTRICT



CIVIC ADDRESS:

12244 102 AVE. SURREY, BC

ZONING INFORMATION:

ZONE:

EXISTING NCP

PROPOSED: RM-30 MULTIPLE RESIDENTIAL SITE DENSITY:

ALLOWABLE:

18 UNITS (20 UPA) ON NET AREA 18 UNITS TOWNHOMES & 1 SFD PROVIDED:

LOT AREA:

GROSS SITE AREA 96,368.00 SFT (8,952.88 SMT) = 2.21 Ac.

SPEA AREA 37,548.00 SFT (3,490.00 SMT) (SHOWN IN RED HATCH) FORTIS BC ROW: 20,600.00 SFT (1,913.78 SMT)

NET SITE AREA(DEVELOPABLE) 38,220.00 SFT (3,549.10 SMT) = 0.88 Ac.

(Including Single Family Lot)

NET SITE AREA(TOWNHOMES) 29,221.00 SFT (2,713.10 SMT) = 0.67 Ac.

LOT COVERAGE (NET)

PERMITTED

899.29 m² / 2713.10 m² = 33.14 % PROPOSED

FLOOR AREA 24,889.28 SFT (2,312.27 SMT) (EXCLUDING AMENITY & GARAGE)

F.A.R 2,312.27 / 2,713.10= .85 (NET)

BUILDING HEIGHT

ALLOWABLE 43 ft (13.00 M) 36'11" ft (11.26 M) PROPOSED

INDOOR AMENITY SPACE

REQUIRED PROPOSED 3 SQ.M. PER UNIT = 3 x 18 UNITS = 54 SQ.M(581.25 SQ.FT.) = 97.17 SQ.M(1,046 SQ.FT.)

OUTDOOR AMENITY SPACE

REQUIRED 3 SQ.M. PER UNIT = 3 x 18 UNITS = 54 SQ.M.(581.25 SQ.FT.)

PROPOSED = 189.02 SQ.M.(2,034.6 SQ.FT.)

SETBACKS:

EAST SIDE 14'-9" (4.50 M) WEST SIDE VARIES SEE SITE PLAN NORTH SIDE 8'- 1" (2.46 M) 44'-10.5" (13.68 M) SOUTH SIDE

PARKING:

RESIDENTIAL:

REQUIRED 2.0STALLS PER UNIT PROVIDED

36.0 STALLS 36.0 STALLS

RESIDENTIAL VISITOR:

REQUIRED : 0.2 STALLS PER UNIT 4.0 STALLS PROVIDED

40.0 STALLS

TOTAL PROVIDED 40.0 STALLS

UNIT AREA								
ГН	THIRE	RD FLO	OR		TOT	ΓAL		
.0	3.0			1299	9.9 SQ.	FT.		
	7			1442	2.1 SQ.	FT.		
	3			1383	3.9 SQ.	FT.		
								201
								BCBC
								H B

SITE LAYOUT

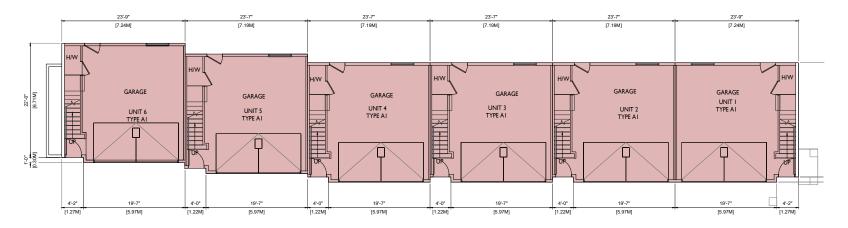


Unit 209-6321 King George Blvd Surrey BC, V3X 1G1 www.flatarchitecture.ca contact@flatarchitecture.ca Ph: 604-503-4484

PROJECT INFO: 18 Units Development at 12244 102 Ave Surrey, BC

15 JULY. 2022 As Noted

Site Layout

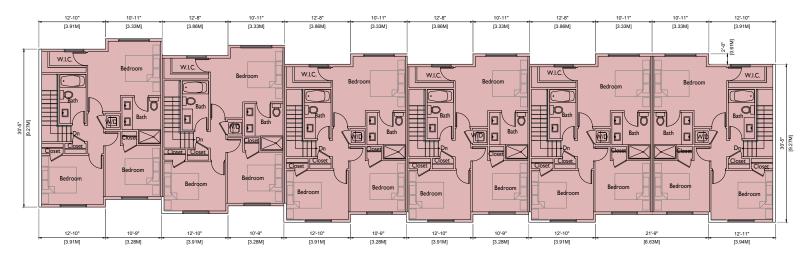


Building-1 Main Floor Plan
Scale: 3/16"=1"-0"



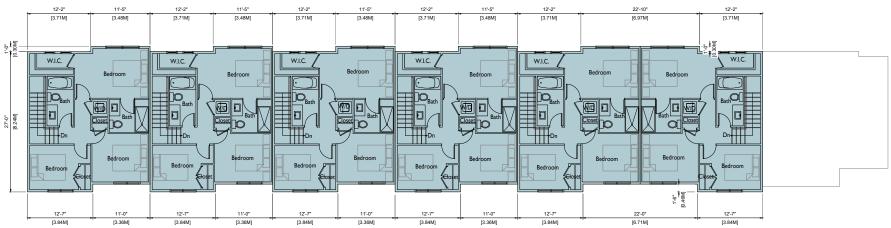
2 Building-1 Second Floor Plan
Scale: 3/16"=1'-0"





Building-1 Third Floor Plan



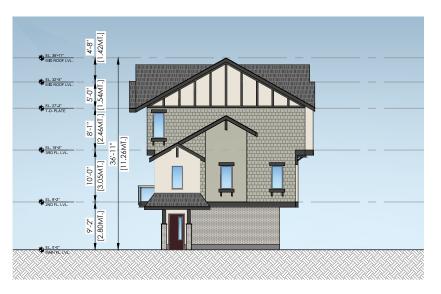


Unit 209-6321 King George Blvd Surrey BC, V3X 1G1 www.flatarchiflecture.ca contact@flatarchiflecture.ca Ph: 604-503-4484 PROJECT INFO: 18 Units Development at 12244 102 Ave Surrey, BC DATE CRAIN BY
15 JULY, 2022 J.G
SCALE PROJECT NO:
As Noted

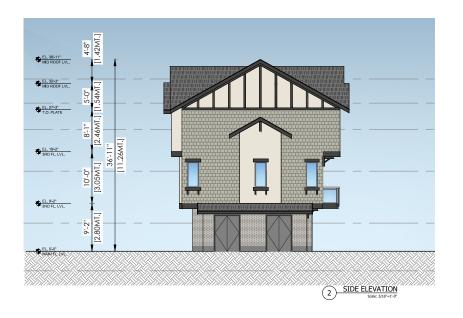
> Building 3 Floor Plans

Third Floor Plan
Scale: 3/16"=1'-0"











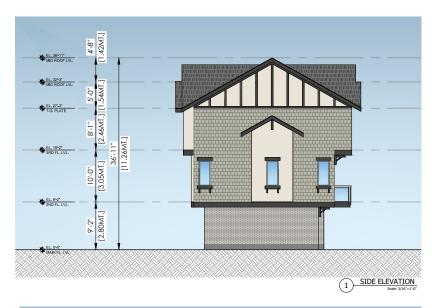


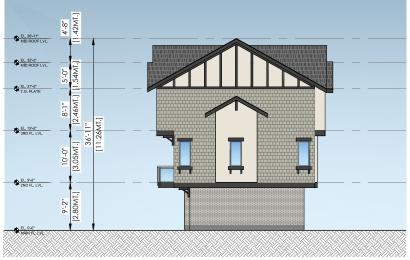




Building 2 ELEVATIONS

A 3.3





Unit 209-6321 King George Blvd Surrey BC, V3X 1G1 www.flatarchitecture.ca contact@flatarchitecture.ca Ph: 604-503-4484 Page Monte of Are Surrey, BC GWARD AND SURVEY BE STORY OF A SURVEY BE STORY OF A SURVEY BC ST 8 2 8 2 9 Building 2 ELEVATIONS A 3.4

SIDE ELEVATION
Scale: 3/16"=1"-0"



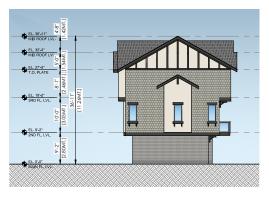


Unit 209- 6321 King George Blvd Surrey BC, V3X 1G1 www.flatarchitecture.ca contact@flatarchitecture.ca Ph: 604-503-4484 RAB Moted

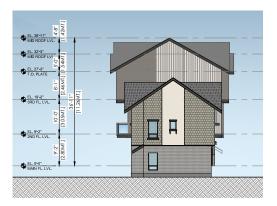
To State of the Control o 8 2 8 8 9 Building 3 ELEVATIONS

A 3.5

PRONT ELEVATION
Scale: 1/8"=1'-0"

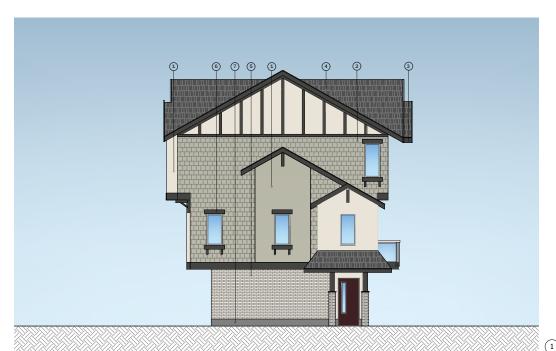






SIDE ELEVATION
Scale: 1/8"=1'-0"





MATERIAL LEGEND

1	HARDIE PANELS RAL 090 90 05
2	HARDIE SHINGLES RAL 100 50 10
	CAVIER (SW 6990)
3	HARDIE PANEL
4	ROOF SHINGLES IRON GREY
5	THIN BRICKS
6	4" HARDIE TRIMS CAVIER (SW 6990)
7	CONCRETE

2 MATERIAL LEGEND


Unit 209- 6321 King George Blvd Surrey BC, V3X 1G1 www.flatarchitecture.ca contact@flatarchitecture.ca Ph: 604-503-4484 Page Monte of Are Surrey, BC GWARD AND SURVEY BE STORY OF A SURVEY BE STORY OF A SURVEY BC ST 8 2 8 8 2


SIDE ELEVATION

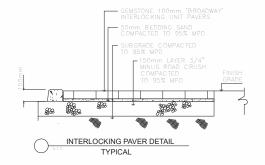
1/4°=1'-0°

Water State of the state of the











REMARKS 1

C.KAVOLINAS & ASSOCIATES INC.

BCSLA CSLA

2462 JONQUIL COURT ABBOTSFORD, B.C. V3G 3E8

PHONE (604) 857-2376

MR. JASWINDER GABRI FLAT ARCHITECTURE

SUITE #209 6321 KING GEORGE BOULEVARD SURREY, B.C. V3X 1G1

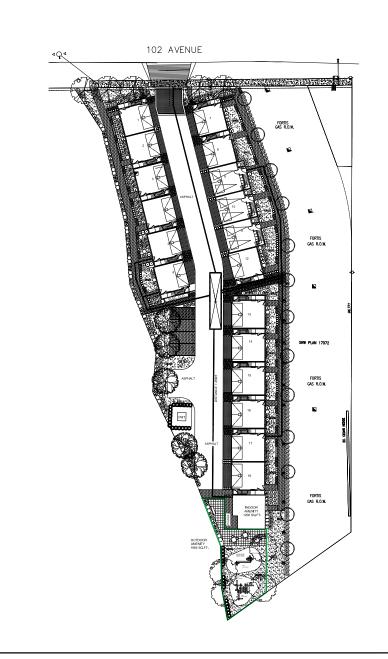
604-503-0167

PLAN VIEW

LANDSCAPE PLAN 18 UNIT TOWNHOUSE DEVELOPMENT

1:250	DATE	JUN/22
	CHED	

PRINTED	JOB No.	
	L-1	\triangle



		PLANT LIST				
KEY	BOTANICAL NAME	COMMON NAME	QTY.	SIZE	SPACING	REMARKS
T_{Δ}	SYRINGA RETICULATA 'IVORY SILK'	LILAC TREE	5	6 CM. CAL.	AS SHOWN	B. & B.
(12 m)	CORNUS FLORIDA 'RUBRUM'	RED FLOWERING DOGWOOD	4	6 CM. CAL.	AS SHOWN	B. & B.
. 72.	ACER CAMPERSTRE 'RED SHINE'	RED SHINE MAPLE	13	6 CM. CAL.	AS SHOWN	B. & B.
$-\infty$	ACER RUBRUM 'BOWHALL'	BOWHALL RED MAPLE	5	6 CM. CAL.	AS SHOWN	B. & B.
4						
	AZALEA JAPONICA 'HINO CRIMSON'		70	#3 POT	90 CM. O.C.	
	 AZALEA JAPONICA 'HINO CRIMSON' AZALEA NORTHERN LIGHTS 'MANDARIN LIGH 	CRIMSON AZALEA TS' NORTHERN LIGHTS AZALEA	38 75	#3 POT	90 CM. O.C.	
	AZALEA JAPONICA (VARIOUS)	AZALEA	14	#3 POT	90 CM. O.C.	
	ABELIA 'EDWARD GOWCHER'	EDWARD GOUCHER ABELIA	57	#3 POT	90 CM. O.C.	
	 BUXUS MACROPHYLLA 'MINTER GEM' 	ASIAN BOXWOOD	134	#3 POT	45 CM. O.C.	
	 HYDRANGEA MACROPHYLLA 'NIKKO BLUE' 	HYDRANGEA	33	#3 P0T	90 CM. O.C.	
	VACCINIUM OVATUM	EVERGREEN HUCKLEBERRY	30	#2 POT	90 CM. O.C.	
	PIERIS JAPONICA 'FOREST FLAME'	LILY-OF-THE-VALLEY	22	#3 P0T	90 CM. O.C.	
	POTENTILLA FRUITICOSA 'PINK WHISPER'	SHRUBBY CINQUEFOIL	23	#3 POT	90 CM, O.C.	
	MEDIUM RHODODENDRON (VARIOUS) POLYSTUCHUM MUNITUM HOSTA (VARIOUS)	RHODODENDRON	104	#3 P0T	90 CM, O.C.	
	POLYSTUCHUM MUNITUM	SWARD FERN	7	#3 P0T	90 CM. O.C.	
	HOSTA (VARIOUS) .	HOSTA	22	∦3 P0T	90 CM. O.C.	
	SYRINGA VULGARIS MICHEL BUCHNER	LILAC	20	#3 POT	90 CM. O.C.	
	 PRUNUS LAUROCERASUS 'OTTO LUYKEN' 	OTTO LUYKEN LAUREL	112	#3 POT	90 CM. O.C.	
	 THUJA OCCIDENTALIS 'SMARAGD' 	EMERALD ARBORVITAE	23	1.50 METERS	70 CM. O.C.	
	(D) TAXUS x MEDIA HICKSI	HICK'S YEW	90	1.50 METERS	70 CM, O.C.	

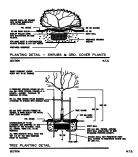
LINE ARCAS 300 mm GROUND CHIEFE MICHS 450 mm SPANN MICHS 450 mm TREE MICS 300 mm MICHINE MICH SALL

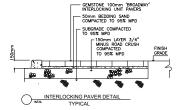
5) ALL PLATING EES SHALL RECEIVE WAS SO WE MAKE WAGE.

(I) PLANT SPECES AND WINELESS MAY NOT BE SHESTERED WINGET THE APPROVAL OF THE LANGESCAPE, ADDRESS.

THE CONTROLLES SALL GUARANTE ALL INTERALS ARE TOTALMARDED FOR A PERSON OF the (1) FILL HAM FROM THE DATE OF FRAIL ACCEPTANCE, MAISSE EMERINES, SECRED, ALL FLANT MAISTER, NOT SERVINGED FOR THE CONTROLLES AND AND DEPAR COST IN THE CONTROLLES AND AND DEPAR COST IN THE CONTROLLES AND AND DEPAR COST IN THE CONTROLLES AND DEPAR COST IN THE CONTROLLES AND THE DEPAR COST IN THE CONTROLLES AND DEPAR COST IN THE CONTROLLES AND THE COST INC.

B) THE COMPRICION SHALL CLEAR ARMA FROM THE STE MAI, RUMBON AS IT ACCUMULATES, MO SHALL, AT THE CONTRIBUTOR OF THE BOOK, LOADE THE BOOK AND THE STE THEREOF BY A CLEAR AND PRESIDENTAL CONDITION, THEY ARMA IN ADMINISTRATION.









STAMPED CONCRETE



EXPOSED AGGREGATE CONCRETE



CONCRETE PAVERS

DATE	REMARKS	
	REVISIONS	

CKAVOLINAS & ASSOCIATES INC BCSLA CSLA

2462 JONQUIL COURT ABBOTSFORD, B.C. V3G 3E8

PHONE (604) 857-2376

MR. JASWINDER GABRI FLAT ARCHITECTURE

SUITE #209 6321 KING GEORGE BOULEVARD SURREY, B.C. V3X 1G1 604-503-0167

PLAN VIEW

LANDSCAPE PLAN 18 UNIT TOWNHOUSE DEVELOPMENT 1224 - 102 AVENUE SURREY, S.C.

SCALE 1: 250	DATE JUN/22
DRAFT	онго
ENG.	CHICD
APPR'D	AS BUILT

PRINTED	JCB No.	
	CPLANNING No.	Δ



INTER-OFFICE MEMO

TO: Manager, Area Planning & Development

- North Surrey Division

Planning and Development Department

FROM: Development Services Manager, Engineering Department

DATE: **July 19, 2022** PROJECT FILE: **7821-0209-00**

RE: Engineering Requirements
Location: 12244 102 Ave

REZONE/SUBDIVISION

Property and Right-of-Way Requirements

- Register 0.50-m Statutory right-of-way (SRW) along 102 Ave and 101A Ave frontage.
- Dedicate cul-de-sac (R=15.24 m) along 101A Ave.
- Dedicate 0.444 m along 102 Ave for ultimate 20.0 m road right of way.

Works and Services

- Construct south side of 102 Ave.
- Construct north side of 101A Ave including cul-de-sac.
- Construct a new 300mm water main along 102 Ave. Fire flow analysis required to determine if further upsizing required in the area to support RM-30 requirements.
- Construct drainage main and sanitary mains along 102 Ave.
- Construct drainage and sanitary mains along 101A Ave.
- Construct on-site storm water mitigation and water quality treatment features.
- Provide storm, sanitary and water service connections to each lot.
- Register applicable legal documents as determined through detailed design.
- Secure necessary approvals from FortisBC for proposed on-site sidewalk.

A Servicing Agreement is required prior to Rezone/Subdivision.

DEVELOPMENT PERMIT/DEVELOPMENT VARIANCE PERMIT

There are no engineering requirements relative to issuance of the Development Permit/ Development Variance Permit, Hazard Lands (Steep Slopes) and Sensitive Ecosystems (Streamside Areas).

Jeff Pang, P.Eng.

Jeffy lang

Development Services Manager

BD

NOTE: Detailed Land Development Engineering Review available on file



July 19, 2022

Planning

THE IMPACT ON SCHOOLS

APPLICATION #: 21 0209 00

SUMMARY

The proposed 1 single family lots and

18 townhouse units are estimated to have the following impact on the following schools:

Projected # of students for this development:

Elementary Students: 5
Secondary Students: 2

September 2021 Enrolment/School Capacity

Prince Charles Elementary	
Enrolment (K/1-7):	36 K + 277
Operating Capacity (K/1-7)	38 K + 373
L. A. Matheson Secondary	
Enrolment (8-12):	1145
Capacity (8-12):	1400

Projected population of school-age children for this development:	9
---	---

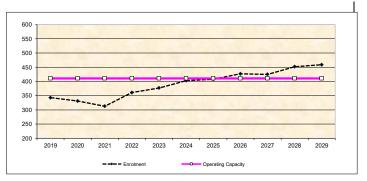
Population: The projected population of children aged 0-19 Impacted by the development. **Enrolment:** The number of students projected to attend the Surrey School District ONLY.

School Enrolment Projections and Planning Update:

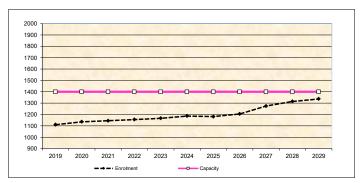
Prince Charles Elementary serves a residential area that sits on top of an escarpment which overlooks a portion of the industrial area along the Fraser River. The 10 year projections indicate there will be growth in the catchment. However, the school is currently operating under capacity and will be able to accommodate all the growth within its current capacity. There are no capital expansion project requests for this school.

As of September 2021, LA Mathieson Secondary is currently operating at 81%. There are no capital expansion project requests for this school.

Prince Charles Elementary



L. A. Matheson Secondary



^{*} Nominal Capacity is estimated by multiplying the number of enrolling spaces by 25 students.

Maximum operating capacity is estimated by multipying the number of enrolling spaces by 27 students.

8.0 TREE PRESERVATION SUMMARY

Surrey Project No: N/A

Address: **12244 102 Ave, Surrey** Registered Arborist: Francis Klimo

On-Site Trees	Number of Trees
Protected Trees Identified	66
(on-site and shared trees, including trees within boulevards and proposed streets and lanes,	
but excluding trees in proposed open space or riparian areas and non-bylaw protected trees)	
Protected Trees to be Removed	22
Protected Trees to be Retained	44
(excluding trees within proposed open space or riparian areas)	
Total Replacement Trees Required:	
Alder & Cottonwood Trees Requiring 1 to 1 Replacement Ratio	
7 X one (1) = 7	
All other Trees Requiring 2 to 1 Replacement Ratio	
15 X two (2) = 30	37 Trees
Replacement Trees Proposed	TBD
Replacement Trees in Deficit	TBD
Protected Trees to be Retained in Proposed [Open Space / Riparian Areas]	TBD

Off-Site Trees	Number of Trees
Protected Off-Site Trees to be Removed	0
Total Replacement Trees Required:	
Alder & Cottonwood Trees Requiring 1 to 1 Replacement Ratio	
0 X one (1) = 0	0
All other Trees Requiring 2 to 1 Replacement Ratio	
0 X two (2) = 0	0
Replacement Trees Proposed	0
Replacement Trees in Deficit	0

Summary, report and plan prepared and submitted by:

Transis lelmo	
(Signature of Arborist)	Date

EX. SAN MH RM=30.91 E.IW=28.71 W.IW=28.70 AREA LOSS=9.4m² AREA GAIN=112.4 Wing. -AREA LOSS=69.8 51215 PLAN 19640 Kip. REF. BCP15047 SCALE BAR 1:500

Klimo & Associates

Revisions		
No.	Date	
1		May 10, 2022
2		June 20, 2022
Consultants		

12244 - 102 AVENUE, SURREY R2

Project Titl

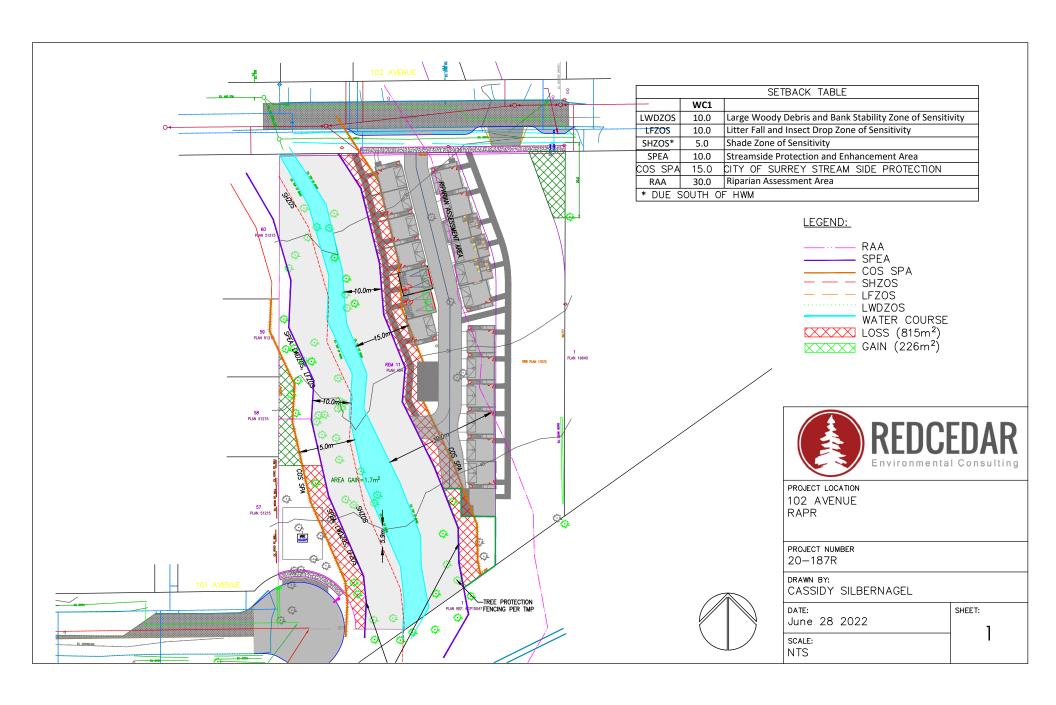
TREE MANAGEMENT PLAN

roject Numbe

Francis R. Klimo ISA Certified Arborist #PN-8149A ISA Certified Tree Risk Assessor (TRAQ) BC Wildlife Danger Tree Assessor #7193

Date March	19, 2021	Sheet #
Scale	1:500	
Drawn		
Checked		

REMOVAL OF TWENTY ONE (21) TREES AS PER ARBORIST REPORT. TREES #7,10,64,67,69-73,83,85-87107,108,200-204,301-302 TO ACCOMMODATE CONSTRUCTION OF PROPOSED HOUSE AS PER ATTACHED APPENDIX A. REPLACEMENT OF TBD TREES ACCEPTABLE TO CITY OF SURREY STANDARDS. REPLACEMENT TREES MUST NOT BE PLANTED WITHIN 3M OF A FOUNDATION OR WHERE THEIR MATURES SIZE WILL INTERFERE WITH UTILITIES, ESPECIALLY OVERHEAD BC. HYDRO SERVICE/TRANSMISSION LINES, NOTE THAT TREES OBVIOUSLY PLANTED AS HEDGEROWS WILL NOT BE COUNTED AS REPLACEMENT TREES, ALL OTHER TREES TO BE RETAINED, MAINTAINED (ESPECIALLY WATERED) AND PROTECTED FOR THE UNDERTAKING. ALL WORK CARRIED OUT AFTER BARRIERS MAY ONLY BE REMOVED WITH THE PREMISSION OF THE CITY ARBORIST OR AT THE SPECIFIC INTERVALS IDENTIFIED IN THE LETTER OF UNDERTAKING. ALL WORK CARRIED OUT AFTER BARRIERS REMOVED MUST BE DONE BY HAND IN CRITICAL ROOTZONES. NO HEAVY EQUIPMENT (INCLUDING BOBCATS) IS TO ENTER CRITICAL ROOTZONES MUST WAS AND HOUSELYING ROOTS OF "TREES TO BE REMOVED" TO REMAINSTUIL FITHEY ARE WITHIN THE CRITICAL ROOTZONE ADDITION OF THE SERS TO BE RETAINED. THEY MAY BE GROUND TO THE SURFACE WITH A STUMP GRINDER, CRITICAL ROOTZONE RADIUS DETERMINATION IS DESCRIBED IN BARRIER DETAIL DRAWING ON THE BACK OF TREE CUTTING PERMIT APPLICATIONS.





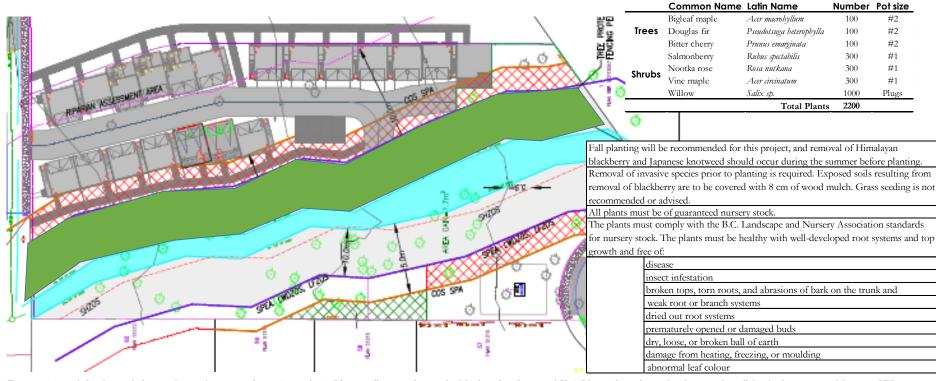


Figure 3. Annotated plan showing the location of proposed restoration planting (green polygon). Planting will occur on the east side of the channel, in the proposed SPA. Plants to be evenly spaced in the area and installed under the supervision of the project QEP.

BUILDING DESIGN GUIDELINES

Neighborhood Boundaries:

102 Avenue to the north, 12300 Block to the east, 101A Avenue (BC Hydro Rwy) to the south, and 12200 Block to the west

Civic address of parent parcel: 12244 102 Avenue, Surrey, B.C.

Subdivision of one "Single Family Residential" (RF) property into one "Multiple Residential" (RM-30) property (18 townhouse units) and one "Single Family Residential" (RF) property

2 lots proposed 18 townhouse units 1 new single family dwelling proposed

Developer: 1365026 BC LTD

Surrey Project #7921-0209-00

Version 1: June 16, 2022

Prepared by:

Simplex

Consultants ltd.

Tejeshwar Singh, b.t.arch, AScT, at.aibc, CRD #102 – 12725, 72 Ave Surrey, B.C. V3W 2M7 p: 604.597.3582 f: 604.597.3513



BUILDING SCHEME SCHEDULE OF RESTRICTIONS TABLE OF CONTENTS

SECTION 1

GENERAL RESTRICTIONS

- 1.1 Definitions
- 1.2 Expiry

SECTION 2

BUILDING DESIGN RESTRICTIONS

- 2.1 Building Siting
- 2.2 Lot Grading
- 2.3 Retaining Walls
- 2.4 Tree Preservation
- 2.5 Landscaping
- 2.6 Driveways and Sidewalks
- 2.7 Building Design Repetition
- 2.8 Building Massing
- 2.9 Corner Lot Design
- 2.10 Roof
- 2.11 Covered Parking
- 2.12 Balconies
- 2.13 Foundation Exposure
- 2.14 Fascia Boards
- 2.15 Building Exterior
- 2.16 Accent Materials and Trim
- 2.17 Windows
- 2.18 Front Entry Design
- 2.19 Chimneys

CITY OF SURREY BUILDING SCHEME SCHEDULE OF RESTRICTIONS

SECTION 1

GENERAL RESTRICTIONS

1.1 Definitions

In this schedule:

"City" means the City of Surrey;

- "construct" and any variation of that term, means to construct, improve, install, affix, place, or alter, or to permit construction, improvements, installation, affixation, placement or alteration;
- "consultant" means an architect in good standing with the Architectural Institute of British Columbia or any successor body, or a registered design consultant in good standing with the National Home Designers Association or any successor body, or a registered building designer and/or a certified residential building designer in good standing with the Applied Science Technologists and Technicians of British Columbia or any successor body, who is appointed by the developer and who is authorized by the City in writing;
- "developer" means the registered owners) of the fee simple or leasehold estate of all of the lots as of the date this schedule is registered in the Land Title Office;
- "improvements" means any building, accessory building in excess of 10 square metres [105 square feet], fence or retaining wall constructed or to be constructed on a lot,
- "Iot" means each lot identified in either the Form 35 or the Form C to which this schedule is attached and any portions or portion of such lot which may be subdivided or consolidated whether by subdivision plan, strata plan or otherwise and "lots" means the aggregate of them;
- "owner" means the registered owner of the fee simple or leasehold estate of a lot,
- "person" means any individual, corporation, society, association, co-operative, joint venture, partnership, trust, unincorporated organization, government, or other legal entity, and includes the owner of a *lot* and the developer,
- "schedule" means this schedule of restrictions and any further schedules or exhibits attached to it (if any);

1.2 Expiry

This Schedule shall have no further force and effect after twenty (20) years from the date of registration of this schedule in the Land Title Office, and shall be discharged from all of the lots by the passage of this time.

SECTION 2

BUILDING DESIGN RESTRICTIONS

For all of the subsections in Section 2, a person will not construct improvements, or develop the lot before, during or after construction of the improvements, unless:

2.1 Building Siting

- (a) that person sites the improvements in accordance with the lot's natural characteristics, existing trees, and neighboring improvements, in relation to the over view or over shadowing of neighboring lots and improvements;
- (b) the siting of the *improvements* complies with the *consultant's* requirements, which may be based on the creation of interesting streetscapes, maximization of privacy, or may be in response to conditions imposed by adjacent *improvements*;
- (c) that person considers all requirements of easements and rights-of-way; and
- (d) that person has verified that the physical location of driveway and curb letdowns, significant trees, cable service boxes, electrical boxes, and streetlights does not conflict with the design or location of the improvements; and

2.2 Lot Grading

(a) established overland flows and/or underground storm sub-surface systems are maintained only in accordance with completed swales and lot grading in accordance with the lot grading plan accepted by the City for the lots;

- (b) the design of the *improvements* is in substantial compliance with the *lot* grading plan for the *lots* which has been reviewed by the consultant and accepted by the City, and the said plan specifies all finished grade elevations as derived from the *lot* grading plan for the *lots* accepted by the City and grade elevations in respect of that *lot*;
- (c) the proposed *lot* grading is in accordance with the *lot* grading plan for the *lot*s accepted by the *City*, which *lot* grading plan will be available from the *City*, and
- (d) that person provides that any changes made to the *lot* do not affect the drainage pattern for the area.

2.3 Retaining Walls

- (a) there is no retaining wall, except if permitted in the *lot* grading plan accepted by the *City* for the *lots*, or if accepted by the *City*. A low profile retaining wall that is no more than 20 cm [7.9 inches] in height, such as landscape ties, is not restricted, provided that such a low profile retaining wall does not result in terraced landscaping;
- (b) the maximum height of a retaining wall is no more than 0.6 meters [2.0 feet], except for a retaining wall below existing grade, including concrete stairwells and covered patios under sundecks;
- (c) retaining walls visible from the street are constructed of architecturally treated masonry or "Allan Blocks", or "Pisa Stone";
- (d) a retaining wall that faces the street, if permitted, is landscaped; and
- (e) retaining walls not visible from the street, if permitted, shall be constructed of architecturally treated masonry, or masonry blocks, or pressure treated landscape ties, except for a retaining wall below existing grade including concrete stairwells and covered patios under sundecks.

2.4 Tree Preservation

- (a) that person does not cut down or remove from the lot any existing trees except if that person:
- (i) obtains a tree cutting permit from the City,
 - (ii) in respect of any tree identified on the tree location plan, obtains a written recommendation by an accredited arborist or other

- tree specialist authorized by the *City*, stating that the tree is diseased and/or hazardous and should be removed and provides such certification to the *City*, and
- (iii) if required by the City as part of the tree cutting permit, replaces any removed tree with a minimum of two other trees elsewhere on the lot which will be a minimum of three meters [10 feet] tall if coniferous, or five centimeters [2 inches] caliper if deciduous.

2.5 Landscaping

- (a) all street fronting yard areas on the lot are landscaped;
- (b) that person completes the front yard landscaping within 60 days of the completion of the *improvements*, except if weather conditions make it impossible to do so, in which case that person will complete that landscaping as expeditiously as possible, and prior to final inspection;
- (c) that person cleans and grades side and rear yards within 60 days of the completion of the *improvements*, and prior to final inspection; and
- (d) each lot shall have a minimum of 450mm absorbent soils; and
- (e) in addition to the planting requirement that person installs the following minimum additional planting materials:
 - (i) <u>Shrubs:</u> on each *lot* provide a minimum of 25 shrubs (3 gallon pot minimum); and
 - (ii) <u>Sod:</u> provide sod from the street to the front face of the home;

2.6 Driveways and Walkways

- (a) only the following construction materials for the driveway are used:
 - (i) exposed aggregate concrete, or
 - (ii) pavers, or
 - (iii) stamped concrete, or
 - (iv) "broom" or "brush-finished" concrete.
- (b) the location of the driveway and walkways avoids significant trees, streetlights, or service boxes, and does not conflict with drainage swales on the *lot* grading plan;
- (c) the front entry walkway material does not differ from that used for the driveway.

2.7 Building Design Repetition

the exterior design of a single family dwelling to be erected on a *lot* shall not be identical or similar to that of an existing or proposed single family dwelling on a *lot* on the same side of the fronting highway within four *lots* measured from the closest *lot* lines. A single family dwelling is deemed to have a similar exterior design to an existing single family dwelling when:

- (a) the front elevation designs are identical or have insignificant variations in the disposition and articulation of design features; or
- (b) the front elevation designs are a mirror image to each other, with or without any variation in architectural details.

2.8 Building Massing

- (a) the building massing of the *improvements* does not create a canyon effect in relation to the open space between the *improvements* above the first storey;
- (b) the building massing for *improvements* on the subject *lot* is to be compatible with the *lot* grading plan and the building massing of *improvements* on adjacent *lots*, in relation to roof design and transition in building height;
- (c) massing designs shall be in accordance with the following principles;
 - the volume of the wall mass of individual architectural elements, such as the front entrance, and feature projections are in proportions normally associated with the declared style of the dwelling; and
 - (ii) wall mass volumes on any street facing facade are allocated to locations on that facade in a manner that results in the achievement of overall balance in the design.

2.9 Corner Lot Design

This section does not apply.

2.10 Roof

(a) **Design**

- (i) the improvements have a varied roof form and design in relation to adjacent improvements; and
- (ii) roofs are designed so as to reduce upper floor massing determined by the consultant.

(b) Pitch

- (i) the minimum roof pitch is 4:12, except as provided in clauses 2.10(b) (ii) and 2.10(b) (iii) herein;
- (ii) the slope of the upper-most roof system shall be reduced where it is determined by the consultant that a roof slope reduction would reduce over-shadowing of neighboring lots, or would preserve view corridors for neighbors;
- (iii) the roof pitch is constant, except where necessary, dual roof pitch may be used; and
- (iv) the maximum roof shall not exceed 9:12.

(c) Material

only the following roofing materials are used:

- (i) Concrete roof tiles, which are in a "shake profile" only, are approved by the Canadian Standards Association (CSA approved), and are approved by the consultant, or
- (ii) Asphalt shingles in a "shake profile" only, with a 30 year or greater warranty, which are accompanied by a pre-formed (manufactured) raised ridge cap, or
- (iii) Environmentally sustainable roofing products in a shake profile only, that meet or exceed the thickness of roofing products specified in clause 2.10 (c) herein.

(d) Color

(i) only the following roof colors are used: grey, brown, or black.

(e) Skylights

(i) skylights which are bubble style are not permitted on street facing elevations.

2.11 Covered Parking

- (a) the parking structure is limited to a two vehicle garage;
- (b) the parking structure is equipped with vehicular entrance doors that close;
- (c) the panel design on the garage doors is of a "raised panel" type that is compatible with the front entry doors; and
- (d) the garage is of a design which reduces the exposed wall mass over the garage door to not more than 1.0 meter [3'-0"].

2.12 Balconies

- (a) there are no, decks, on the front or sides of the single family dwelling, except:
 - (i) covered entry verandas are permitted at the main floor at the front side of the home; or
 - (ii) decorative balconies on the second floor upon consultants approval or enclosed within a roof.

2.13 Foundation Exposure

(a) exposed concrete foundations do not exceed 0.3 meters [12 inches] in height measured from the finished grade to the underside of the siding, except for stepped foundations to accommodate the finished grade of the lot.

2.14 Fascia Boards

- (a) fascia boards and barge boards are fully finished on all exposed sides;
- (b) where fascia boards are used, the fascia boards are of a minimum dimension of 2x8 nominal; and

(c) where barge boards are used, the barge boards are of a minimum dimension of 2x10 nominal, and are accompanied by 1x4 or larger trim applied to the top side of the barge board.

2.15 Building Exterior

- (a) General
 - (i) not more than four different cladding materials, excluding trim, may be applied to any elevation.
- (b) Materials
 - (i) only the following materials are used, with required accent materials measured as a percentage of the exposed wall face on the front facade, including window and door area:

Main cladding material	Minimum Required Accent materials
Stucco	20% brick or stone
Stucco	25% cedar, wood shingles, or hardiplank
Stucco	20% cedar plus 8% brick or stone
Vinyl Siding	25% brick or stone
Vinyl Siding	25% cedar or wood shingles
Vinyl Siding	20% cedar plus 10% brick or stone
Hardiplank	20% brick or stone
Hardiplank	25% cedar or wood shingles
Hardiplank	20% cedar plus 10% brick or stone

Brick or stone veneer: Even toned in brown or grey hues only with grey or earth tone mortar.

- (c) Colors
 - (i) only the following range of colors are used on exterior cladding materials:
 - colors from a neutral and natural (earth tone) color palette including white, cream, greys, charcoal, browns, clay, sage, and other earth tones; and

- trim or wall cladding colours outside neutral and natural colour palettes such as navy blue, forest green, colonial red, amber-yellow or other colours which are approved by the consultant;
- (ii) only the following range of colours on the trim are used:
 - lighter or darker shades of colours as specified in subsection (i) above.
- (iii) cedar trim is used only if it is sealed to prevent the leaching of stains onto the cladding material.

2.16 Accent Materials and Trims

- (a) accents such as brick or stone are not used unless they turn the comer and extend a minimum of 0.9 metres [3.0 feet] or to a vertical break in the return wall such as a chimney or a wall projection, except that where a stone or brick return is designed to simulate a column, the return shall be at least equal to the width of the column face;
- (b) brick or stone are not used as an accent on the front face unless it covers at least 20% of the exposed face, preferably located at the base of the wall face, or is in accordance with the table in clause 2.15(b) herein;
- (c) brick or stone on the street face is used only if the colour, pattern, and texture are compatible with the siding;
- (d) there is no use of concrete blocks or jumbo blocks which are exposed to the exterior;
- (e) min 1x4 nominal trim is used on all street facing elevations;
- (f) mortar shall be grey or earth tone colors only;
- (g) the base of the structure at the front of the home is defined by the use of 2x10 nominal raised base trim, or by the use of a soldier course of brick, or by the use of a stone accent material;
- (h) not less than three of the following details shall be included on all new homes: furred out wood posts, articulated wood post bases, wood dentil details, louvered wood vents, decorative wood braces, articulated gable ends, and generous trim around windows, doors and key focal openings; and
- (i) all trim elements specified on the final drawings and specifications are applied as indicated to the structure.

2.17 Windows

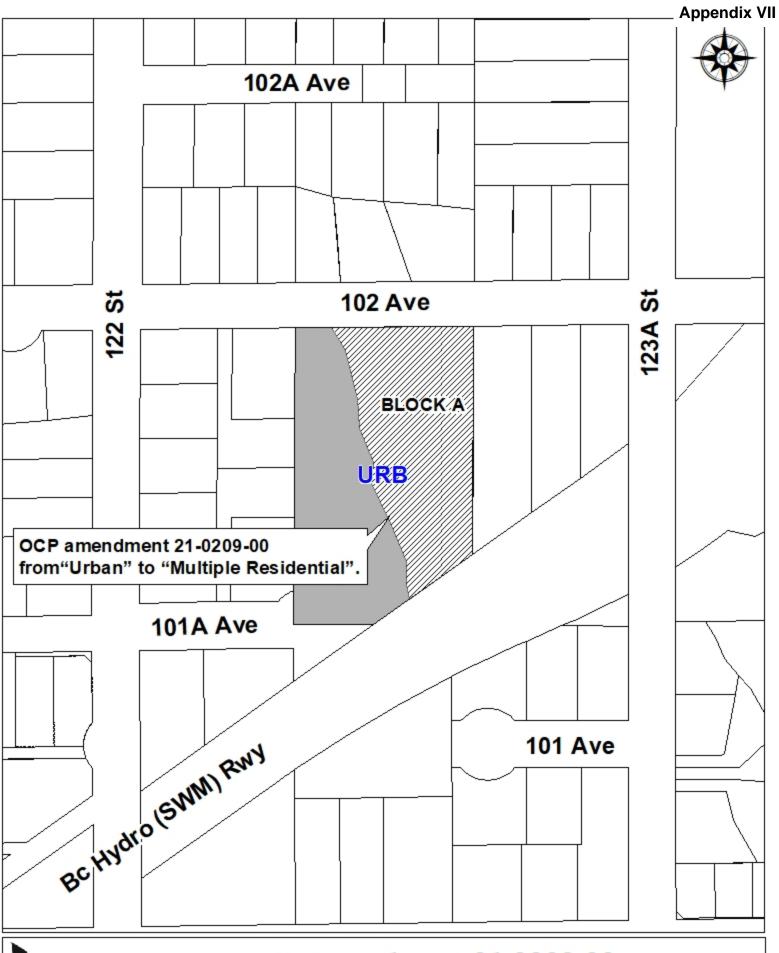
- (a) window openings on the front facade are only of a consistent geometrical shape with the exception that a main feature window on the lower floor may be of a different shape providing, in the opinion of the consultant, that the feature window shape contributes to both the interest and consistency of the overall theme; and
- (b) there are no basement windows on the front facade, except to complement unique site grading.

2.18 Front Entry Design

(a) the single family dwelling does not have a front entrance exceeding a height of 3.66 meters [12'-0'] measured from the top of the stoop slab to the underside of the entry roof, unless determined by the consultant on the strength of architectural features; and

2.19 Chimneys

- (a) all exterior chimneys visible from the street adjacent to the *lot* are constructed only if they are continuous to grade, with a foundation; or
- (b) if the chimneys are used as an architectural element based upon the consultants approval.





OCP Amendment 21-0209-00

Proposed OCP amendment from "Urban" to "Multiple Residential".



CITY OF SURREY

(the "City")

DEVELOPMENT VARIANCE PERMIT

NO.: 7921-0209-00 Issued To: ("the Owner") Address of Owner: This development variance permit is issued subject to compliance by the Owner with all 1. statutes, by-laws, orders, regulations or agreements, except as specifically varied by this development variance permit. This development variance permit applies to that real property including land with or 2. without improvements located within the City of Surrey, with the legal description and civic address as follows: Parcel Identifier: 011-565-781 Lot 11 Except: Right of Way of the Vancouver Power Co. Ltd. Shown Red on Plan with Fee Deposited 21786F, Block 3 Section 30 Block 5 North Range 2 West New Westminster District Plan 454 12244 - 102 Avenue (the "Land") As the legal description of the Land is to change, the City Clerk is directed to insert (a) 3. the new legal description for the Land once title(s) has/have been issued, as follows: Parcel Identifier: (b) If the civic address(es) change(s), the City Clerk is directed to insert the new civic address(es) for the Land, as follows:

4. Surrey Zoning By-law, 1993, No. 12000, as amended is varied as follows:

- (a) In Table B.2 of Part 7A "Streamside Protection", the minimum streamside setback area for a "Class B Stream" is reduced from 15 metres to 10 metres, as measured from top-of-bank.
- 5. This development variance permit applies to only the portion of the Land OR shown on Schedule A which is attached hereto and forms part of this development variance permit. This development variance permit does not apply to additions to, or replacement of, any of the existing buildings shown on attached Schedule A which is attached hereto and forms part of this development variance permit.
- 6. The Land shall be developed strictly in accordance with the terms and conditions and provisions of this development variance permit.
- 7. This development variance permit shall lapse if the Owner does not substantially start any construction with respect to which this development variance permit is issued, within two (2) years after the date this development variance permit is issued.
- 8. The terms of this development variance permit or any amendment to it, are binding on all persons who acquire an interest in the Land.
- 9. This development variance permit is not a building permit.

AUTHORIZING RESOLUTION PASSED BY THE COUNCIL, THE DAY OF , 20 . ISSUED THIS DAY OF , 20 .

Mayor – Doug McCallum

City Clerk – Jennifer Ficocelli

