

## City of Surrey ADDITIONAL PLANNING COMMENTS Application No.: 7920-0155-00

Planning Report Date: July 25, 2022

#### **PROPOSAL:**

- **OCP Amendment** to allow for an FAR of 1.3 within the Mixed Employment land use designation
- Rezoning from RA to CD (based on IB-3)
- Development Permit

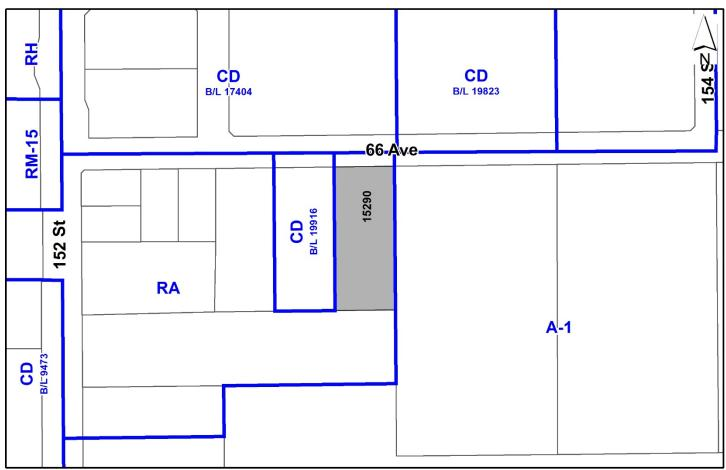
to permit the development of a 4,478 square metre business park building with accessory commercial uses.

LOCATION: 15290 - 66 Avenue

**ZONING:** RA

**OCP DESIGNATION:** Mixed Employment

NCP DESIGNATION: Business Park



#### **RECOMMENDATION SUMMARY**

- By-law Introduction and set date for Public Hearing for:
  - OCP Amendment; and
  - Rezoning.
- Approval to draft Development Permit for Form and Character.

#### DEVIATION FROM PLANS, POLICIES OR REGULATIONS

• Proposing an Amendment to the Official Community Plan (OCP) to allow for a Floor Area Ratio (FAR) of 1.3 within the Mixed Employment land use designation.

#### RATIONALE OF RECOMMENDATION

- The proposal requires an amendment to the Mixed Employment designation in the Official Community Plan (OCP) in order to increase the allowable density. The increased density will support the desirable intensification of employment uses.
- The proposal partially complies with the land use designation in the East Newton Business Park Plan.
- The proposed density and building form are appropriate for this part of East Newton Business Park fronting 66 Avenue.
- The proposal generally complies with the Development Permit requirements in the OCP for Form and Character.
- The office park building is attractive and provides a dynamic addition to the East Newton Business Park by continuing the high-standard for the form, design, and character of future business park buildings within the surrounding neighbourhood.
- At the Regular Council Land Use meeting of June 13, 2022, Council directed staff to work with the applicant to bring the application forward for Council Consideration based on the current version of the proposal submitted by the Applicant.

#### RECOMMENDATION

The Planning & Development Department recommends that:

1. A By-law be introduced to amend the OCP, 'Table 7a: Land Use Designation Exceptions' to allow for an FAR of 1.3 within the Mixed Employment land use designation and a date for Public Hearing be set.

| "Bylaw        | Land Use            | Site Specific  | Site Specific                                     |
|---------------|---------------------|--|---|
| No.           | Designation         | Property   | Permission  |
| Bylaw # 20XXX | Mixed<br>Employment | 15290 – 66 Avenue<br>(012-192-198, Lot 5 Section 14<br>Township 2 New Westminster<br>District Plan 1442) | Density permitted up to 1.3 FAR (net calculation) |

- 2. Council determine the opportunities for consultation with persons, organizations and authorities that are considered to be affected by the proposed amendment to the Official Community Plan, as described in the Report, to be appropriate to meet the requirement of Section 475 of the Local Government Act.
- 3. A By-law be introduced to rezone the subject site from "One-Acre Residential Zone (RA)" to "Comprehensive Development Zone (CD)" based on the "Business Park 2 Zone (IB-3)" and a date be set for Public Hearing.
- 4. Council authorize staff to draft Development Permit No. 7920-0155-00 generally in accordance with the attached drawings (Appendix I).
- 5. Council instruct staff to resolve the following issues prior to final adoption:
  - (a) ensure that all engineering requirements and issues including restrictive covenants, dedications, and rights-of-way where necessary, are addressed to the satisfaction of the General Manager, Engineering;
  - (b) resolution of all urban design issues to the satisfaction of the Planning and Development Department;
  - (c) submission of a finalized landscaping plan and landscaping cost estimate to the specifications and satisfaction of the Planning and Development Department;
  - (d) submission of a finalized tree survey and a statement regarding tree preservation to the satisfaction of the City Landscape Architect;

- (e) demolition of existing buildings and structures to the satisfaction of the Planning and Development Department; and
- (f) registration of a Section 219 Restrictive Covenant to adequately address the City's needs with respect to public art, to the satisfaction of the General Manager Parks, Recreation and Culture.

#### SITE CONTEXT & BACKGROUND

| Direction                 | <b>Existing Use</b>       | NCP Designation | <b>Existing Zone</b> |
|---------------------------|---------------------------|-----------------|----------------------|
| Subject Site              | Single family dwelling    | Business Park   | RA                   |
| North (Across 66 Avenue): | Business park<br>building | Business Park   | CD (Bylaw no.        |
| East:                     | Business Park building    | Business Park   | 17404)<br>A-1        |
| South:                    | Single family dwelling    | Business Park   | RA                   |
| West:                     | Surface Parking<br>Lot    | Business Park   | CD (Bylaw No. 19916) |

#### **Context & Background**

- The subject site is approximately 0.35 hectares in size located at 15290 66 Avenue.
- The subject property is designated as "Mixed Employment" in the Official Community Plan (OCP) and designated as "Business Park" in the East Newton Business Park Neighbourhood Concept Plan (NCP). The subject site is currently zoned One-Acre Residential (RA) Zone.
- The East Newton Business Park NCP area is approximately 38 hectares (94.5 acres) in size. It is bounded by 152 Street to the west and the Agricultural Land Reserve ("ALR") to the north, east, and south. Major east-west streets that run through the plan area include 68 Avenue and 66 Avenue. This NCP was planned to support employment lands and is designated predominantly "Business Park". The NCP envisioned low-impact business park uses such as high-tech industries, development companies, light industrial/manufacturing, and corporate head offices.
- The East Newton Business Park NCP was amended on March 9, 2020, to replace the "Live & Work (of future business park)" designation with "Business Park". This included sites south of 66 Avenue. The NCP Amendment was proposed to maximize employment opportunities and bring the East Newton Business Park NCP into compliance with the City of Surrey employment policies.

- A Stage 1 report for Development Application No. 7920-0155-00 was presented to Council at the Regular Council Land Use meeting of June 13, 2022 (Appendix V) seeking direction on the proposal. Staff recommended the application be referred back to staff to work with the applicant to increase the percentage of Floor Area Ratio (FAR) designated for industrial uses within the proposed mixed-use building. Staff expressed concerns that the approval of this proposal may lead to more requests for similar OCP amendments which will increase the amount of office space within the interior of the East Newton Business Park at the expense of lands available for industrial development.
- At the June 13, 2022, Regular Council Land Use meeting Council directed staff to work with the applicant to bring the application forward for Council Consideration based on the current version of the proposal submitted by the Applicant.

#### **DEVELOPMENT PROPOSAL**

#### **Planning Considerations**

• The applicant proposes an OCP Amendment to increase the allowable density in the Mixed Employment designation from 1.0 FAR to 1.3 FAR; rezoning from "One-Acre Residential Zone (RA)" to Comprehensive Development Zone (CD) based on the "Business Park 3 Zone (IB-3)", and a Development Permit for Form and Character to permit the development of a 4,478 square metre business park building with accessory commercial uses.

|                         | Proposed             |
|-------------------------|----------------------|
| Lot Area                |                      |
| Gross Site Area:        | 3,452 m <sup>2</sup> |
| Road Dedication:        | N/A                  |
| Net Site Area:          | 3,452 m <sup>2</sup> |
| Number of Lots:         | 1                    |
| Building Height:        | 19.2 metres          |
| Floor Area Ratio (FAR): | 1.3                  |
| Floor Area              |                      |
| Industrial/Office:      | 4,008 m <sup>2</sup> |
| Commercial:             | 470 m²               |
| Total:                  | 4,478 m <sup>2</sup> |

#### Referrals

Engineering: The Engineering Department has no objection to the project

subject to the completion of Engineering servicing requirements as

outlined in Appendix II.

Parks, Recreation &

Culture:

Parks accepts the removal of City Trees C1, C2, C3 and C4 as recommended by the submitted arborist report. Compensation is

to be collected as part of the onsite Tree Cutting Permit

application, payable before Final Adoption.

Surrey Fire Department: No concerns.

Advisory Design Panel:

The application was not referred to the ADP but was reviewed by staff and found satisfactory.

#### **Transportation Considerations**

- The existing 66 Avenue allowance has already achieved the 20 metre ultimate road right-of-way width. No additional dedication is required under the subject application.
- The applicant is required to construct the south side of 66 Avenue and register a 0.5 metre Statutory Right-of-Way (SRW) along the 66 Avenue frontage.
- Two accessible bus stops are located within 300 metres of the subject site on the east and west sides of 152 Street. TransLink's Bus Route No. 345 and 375 serve the area, connecting White Rock Centre and King George Station, and White Rock Centre and Guildford Centre, respectively.
- The Johnston Greenway multi-use path (MUP) will be constructed near to the subject site along 152 Street. Once the entirety of the Johnston Greenway is completed, the MUP will connect 64 Avenue in the south, the East Newton Business Park, and areas to the north with several other MUP's, including to Surrey Lake, Guildford Town Centre, and Bear Creek Park.

#### **Sustainability Considerations**

• The applicant has met all of the typical sustainable development criteria, as indicated in the Sustainable Development Checklist.

#### **POLICY & BY-LAW CONSIDERATIONS**

### **Regional Growth Strategy**

- The subject site is designated Mixed Employment in the Metro Vancouver Regional Growth Strategy (RGS).
- The proposed business park building complies with the Mixed Employment designation.

#### Official Community Plan

#### Land Use Designation

- The subject site is designated Mixed Employment in the OCP. The Mixed Employment designation has a maximum Floor Area Ratio (FAR) of 1.0.
- The applicant proposes an Amendment to the OCP to allow for increased density within the Mixed Employment designation from 1.0 FAR to 1.3 FAR.

#### Amendment Rationale

- The East Newton Business Park Neighbourhood Concept Plan (NCP) was adopted by Council in 1999 and is reflective of the form of development that was appropriate at that time. There is currently a considerable shortage of industrial and business park lands in the region and since 1999, densities have steadily increased due to increased cost of land and changing market conditions. While staff have reservations about the increased density for office uses in the absence of industrial floor area at this site, which could set future precedent for more requests for similar OCP amendments, Council directed staff to bring forward the proposal for consideration.
- The applicant has agreed to eliminate certain parking intensive non-business park related accessory uses, including:
  - o Community Services
  - o Assembly halls;
  - o Child care centres; and
  - o Limiting eating establishments to a maximum size of 150 square metres.
- The elimination of these uses will mean that a greater percentage of floor area will be allocated to traditional business park uses and help mitigate parking concerns, as has been experienced with other properties in East Newton Business Park.

#### Themes/Policies

• B6.6 – Design buildings to enhance the activity, safety, and interest of adjacent public streets, plazas, and spaces.

(The proposed development is oriented towards 66 Avenue with expansive two-level spandrel glazing.)

• E1.20 – Encourage the continued expansion of high-tech, research and development and light manufacturing to locate within Mixed Employment areas that are accessible to major transportation corridors and/or frequent transit services.

(The proposed development is compatible with the Mixed Employment designation and adds a significant number of employment opportunities in East Newton Business Park. The subject site is also located near the major arterial transportation corridor of 152 Street, which provides important connections into and out of East Newton Business Park.)

#### **Secondary Plans**

#### <u>Land Use Designation</u>

- The subject site is designated "Business Park" in the East Newton Business park Neighbourhood Concept Plan.
- The proposed business park development with accessory commercial uses complies with the land use designation for the site.

#### CD By-law

- The applicant is proposing a "Comprehensive Development Zone (CD)" to accommodate a proposed business park building on the subject site. The proposed CD By-law for the identifies the uses, densities and setbacks proposed. The CD By-law will have provisions based on the "Business Park 3 Zone (IB-3)".
- A comparison of the density, lot coverage, setbacks, building height and permitted uses in the IB-3 Zone and the proposed CD By-law is illustrated in the following table:

| Zone                 | IB-3 Zone                                     | Proposed CD Zone                  |
|----------------------|---|-----------------------------------|
| Unit Density:        | n/a   | n/a                               |
| Floor Area Ratio:    | 1.0   | 1.3                               |
| Lot Coverage:        | 60%   | 60%                               |
| Yards and Setbacks   |   |                                   |
| North:               | 7.5 m   | 7.5 m                             |
| East:                | 7.5 m   | 5.0 m                             |
| South:               | 7.5 m   | 7.5 m                             |
| West:                | 7.5 m   | 7.5 m                             |
| Height of Buildings  |   |                                   |
| Principal buildings: | 14 m  | 19.85 m                           |
| Accessory buildings: | 6 m   | 6 m                               |
| Permitted Uses:      | Light impact industry                         | • Light impact                    |
|                      | Office uses                                   | industry                          |
|                      | General service uses                          | Office uses                       |
|                      | Warehouse uses                                | General service uses              |
|                      | Distribution centres                          | Warehouse uses                    |
|                      | Liquor Manufacturing                          | Distribution centres              |
|                      | Accessory Uses                                | Liquor                            |
|                      | o Personal service uses with                  | Manufacturing                     |
|                      | some limitations                              | Accessory Uses                    |
|                      | o Recreational facilities                     | o Personal                        |
|                      | o Eating establishments limited               | service uses                      |
|                      | to 200 seats                                  | with some                         |
|                      | <ul> <li>Community service uses</li> </ul>    | limitations                       |
|                      | <ul> <li>Assembly halls limited to</li> </ul> | o Eating                          |
|                      | churches                                      | establishments                    |
|                      | <ul> <li>Child care centres</li> </ul>        | limited to 150                    |
|                      | <ul> <li>Dwelling unit</li> </ul>             | square metres                     |
|                      |   | <ul> <li>Dwelling unit</li> </ul> |
| Parking (Part 5)     | Required                                      | Proposed                          |
| Number of Stalls     | ,   |                                   |
| Commercial:          | 12  | 12                                |
| Industrial:          | 3   | 3                                 |
| Office:              | 95  | 95                                |
| Total:               | 110   | 110                               |
| Small (%):           | 39 (35%)                                      | 24 (22%)                          |

• The proposed CD Zone includes the following changes to the IB-3 Zone:

- o Increase in permitted floor area ratio from 1.0 to 1.30;
- o Increase in building height from 14 metres to 19.85 metres;
- o Decreased setback on the east property line; and
- Elimination of certain parking intensive uses such as:
  - Community Services;
  - Assembly halls;
  - Child care centres; and
  - Limiting the size of eating establishments to a maximum of 150 square metres.
- Banquet halls, child care centres, and larger eating establishments require a significant
  amount of parking in accordance with Part 5 of the Surrey Zoning By-law. The elimination of
  these uses and restricting eating establishments exceeding 150 square metres among other
  uses, will limit future parking shortages on the property. In exchange for eliminating and
  restricting these uses, the CD Zone allows for an increase in the permitted Floor Area Ratio.
- The "Business Park 3 Zone (IB-3)" accommodates a maximum of three-storeys or 14 metres. The increased building height will accommodate one additional floor along with the required screening of mechanical equipment on the roof.
- The reduced setbacks on the east property line will facilitate a more efficient building layout given the smaller size of the site.

#### **Public Art Policy**

• The applicant will be required to provide public art or register a Restrictive Covenant agreeing to provide cash-in-lieu, at a rate of 0.5% of construction value, to adequately address the City's needs with respect to public art, in accordance with the City's Public Art Policy requirements. The applicant will be required to resolve this requirement prior to consideration of Final Adoption.

#### **PUBLIC ENGAGEMENT**

• Pre-notification letters were sent on June 2, 2022, and the Development Proposal Signs were installed on May 31, 2022. Staff did not receive any responses from neighbouring residents in response to the public engagement documents.

#### **DEVELOPMENT PERMITS**

#### Form and Character Development Permit Requirement

• The proposed development is subject to a Development Permit for Form and Character and is also subject to the urban design guidelines in the East Newton Business Park Plan.

- The proposed development generally complies with the Form and Character Development Permit guidelines in the OCP and the design guidelines in the East Newton Business Park Plan.
- The office park building is attractive and provides a dynamic addition to the East Newton Business Park by continuing the high-standard for the form, design, and character of future business park buildings within the surrounding neighbourhood. The building façade features a high-quality curtain wall system with tinted and spandrel glazing on the upper levels. Other building materials include hardie panels in neutral colours and designed in projecting fins, and salvaged wood details in natural wood tone. Clear double-glazed storefront glazing and doors are provided for first-floor tenants.
- The remaining three floors are designated as office uses in keeping with the intent of the "Business Park" land use designation in the East Newton Business Park NCP.
- The applicant is proposing fascia signage for the ground floor tenants, facing 66 Avenue, and towards the eastern property line. The fascia signage is proposed in channel lettering above each tenant entry. Future tenants will need to submit a Sign Permit Application in accordance with this DP and the Sign By-law.
- If the same tenant occupies several units, only two signs per tenant will be permitted provided they are not located on the same façade, as per the Sign By-law.

#### Landscaping

- The proposed landscaping consists of a 7.5 metre wide landscape buffer on 66 Avenue and a 1.2-2.0 metre landscape buffer on the interior property lines abutting neighbouring lots.
- The landscape plan proposes a total of 34 trees to be planted on the site including deciduous and coniferous trees: Columnar Bowhall Maple, Pacific Sunset Maple, Jubilee Alaskan Cedar, Worplesdon Sweet Gum, and Serbian Spruce. The proposed tree plantings will be complimented by a variety of shrubs and ground cover.

#### **Outstanding Items**

- There are a limited number of Urban Design items that remain outstanding, and which do not affect the overall character or quality of the project. These generally include refinement to the eastern property line interface grades.
- The applicant has been provided a detailed list identifying these requirements and has agreed to resolve these prior to Final Approval of the Development Permit, should the application be supported by Council.

#### **TREES**

• Jeff Ross, ISA Certified Arborist of Mike Fadum and Associates Ltd. prepared an Arborist Assessment for the subject property. The table below provides a summary of the tree retention and removal by tree species:

Table 1: Summary of Tree Preservation by Tree Species:

| Tree Species  | Existing                      |          | Remove     | Retain |
|---|-------------------------------|----------|------------|--------|
| (excluding  | <b>Deciduo</b><br>g Alder and |          | ood Trees) |        |
| Cherry  | ]                             | L        | 1          | 0      |
| Locust, black   | 3                             | 3        | 3          | 0      |
| Plum sp.  | ]                             | L        | 1          | 0      |
|   | Conifero                      | us Trees |            |        |
| Cedar, western red  | 2                             | 2        | 2          | 0      |
| Cypress, Lawson   | ]                             | -        | 1          | 0      |
| Falsecypress, Boulevard   | ]                             |          | 1          | О      |
| <b>Total</b> (excluding Alder and Cottonwood Trees)                 | Ğ                             | )        | 9          | o      |
| Total Replacement Trees Proposed (excluding Boulevard Street Trees) |                               |          | 35         |        |
| Total Retained and Replacement Trees                                |                               | 35       |            |        |
| Contribution to the Green City Program                              |                               |          | N/A        |        |

- The Arborist Assessment states that there are a total of 9 mature trees on the site and no Alder and Cottonwood trees. It was determined that o trees can be retained as part of this development proposal. The proposed tree retention was assessed taking into consideration the location of services, building footprints, road dedication and proposed lot grading.
- For those trees that cannot be retained, the applicant will be required to plant trees on a 2 to 1 replacement ratio. This will require a total of 18 replacement trees on the site. The applicant is proposing 34 replacement trees, exceeding City requirements.
- The new trees on the site will consist of a variety of trees including Columnar Bowhall Maple, Pacific Sunset Maple, Jubilee Alaskan Cedar, Worplesdon Sweet Gum, and Serbian Spruce.
- In summary, a total of 35 trees are proposed to be replaced on the site. As the applicant is exceeding the tree replacement requirements no contribution to the Green City Program is required.

#### INFORMATION ATTACHED TO THIS REPORT

The following information is attached to this Report:

Appendix I. Site Plan, Building Elevations, Landscape Plans and Perspective

Appendix II. Engineering Summary

Appendix III. Summary of Tree Survey and Tree Preservation

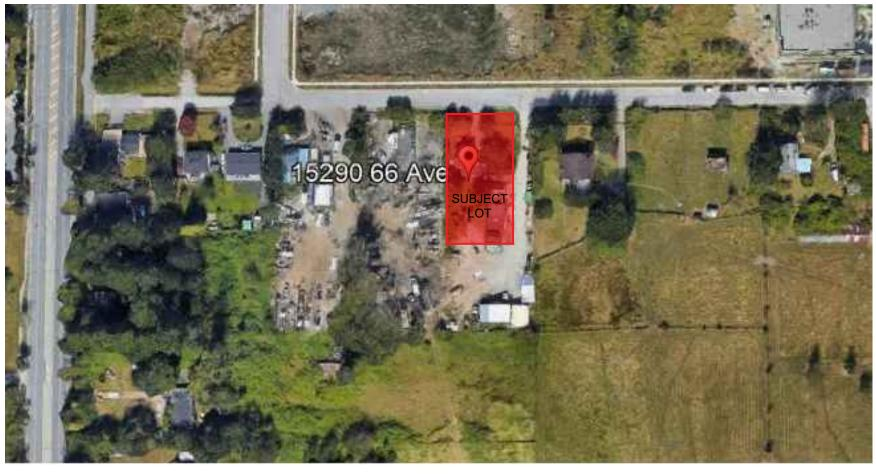
Appendix IV. OCP Redesignation Map

Appendix V. Original Planning Report dated June 13, 2022 (with appendices removed)

approved by Shawn Low

Jeff Arason Acting General Manager Planning and Development

WS/cm



# PROPOSED MIXED USEINDUSTRIAL DEVELOPMENT

15290 - 66TH AVENUE, SURREY, BRITISH COLUMBIA

#### PROJECT DIRECTORY

CLIENT:
EMPIRE PARK INC.
6611- 152A STREET,
SURREY, B.C.
CONTACT: KULJIT MINHAS
KULJITMINHAS@GMAIL.COM

PROJECT ARCHITECT:
DF ARCHITECTURE INC.
350-10851 SHELLBRIDGE ROAD,
Richmond, B.C. V6X 3W9
CONTACT: JESSIE ARORA
T 604 284 5194
gessie@dfarchitecture.ca info@dfarchitecture.ca

SURVEYOR:
DHAWAL AND ASSOCIATES.
LAND SURVEYIN INC.
#216-12899 76TH AVENUE
SURREY, B.C., V3W1E6
CONTACT: KEN SCHUURMAN
T 604-501-6188
INFO@DHALIWALSURVEY.COM

## LANDSCAPE ARCHITECT: M2 LANDSCAPE ARCHITECTURE

#220-26 LORNE MEWS
NEW WESTMINSTER, BC, V3M3L7
CONTACT: BAHAREH NASIRI
T 604-553-0044
BAHAREH.NASSIRI@M2LA.COM

BAHAREH.NASSIRI@M2LA.COM

COASTLAND ENGINEERING & SURVEYING LTD. #101, 19292 - 60 AVE. Surrey, BC, V3S3M2 CONTACT: MICHAEL E.HELLE T 604-532-9700

ARBORIST MIKE FADUM ASSOCIATE LTD. #105, 8277 - 129 ST.

#105, 8277 - 129 ST.
Surrey, BC.
CONTACT: MIKE FADUM
T 778-593-0300
MFADUM@FADUM.CA

HELL@COASTLAND.BC.CA.

#### DRAWING SHEET SCHEDULE

A-001 COVER PAGE A-002 PROJECT DATA A-003 SURVEY PLAN A-004 BASE PLAN

A-100 SITE PLAN
A-101 FIRE DEPT. SITE PLAN

A-201 TO A-205 FLOOR PLANS A-301 TO A-302 ELEVATIONS

A-501

A-301 TO A-302 ELEVATIONS STREETSCAPE

A-401 TO A-402 SECTIONS

DETAILS

2022-07-08 H DP RESUBMISSION
2022-06-01 DP RESUBMISSION
2022-06-15 F DP RESUBMISSION
2021-07-16 D PRESUBMISSION
2021-07-16 D DP RESUBMISSION
2021-03-16 C DP RESUBMISSION
2021-03-16 D POR RESUBMISSION
2020-05-12 B POR CLEHA TREVIEW
2020-01-24 A DP SUBMISSION



RICHMOND, BRITISH COLUME CANADA V6X 2W9 T (604)284-5194 F (604)284-51: info@dfarchitecture.c:

MIXED USE INDUSTRIAL DEVELOPMENT 15290 - 66 AVENUE, SURREY,BC

CUDM: KULJIT MINHAS EMPIRE PARK INC. 6611 - 152A STREET, SURREY,BC

#### COPYRIGHT RESERVED. THIS FLAN AND DESIGN ARE, AND AT IMES REMAIN THE EXCLUSIVE PROPERTY OF DF ARCHTECT. NO. AND CAMPOT SE USED OR REPRODUCED WITHOUT THE INCHITECT'S WRITTEN CONSENT.

AND-PRICE PS

OPERATOR IN THE PS

OPERATOR IN

07/19/2022


COVER SHEET

DRAWING NO.: A-001

J

| CIVIC ADDRESS :  |  | 15290 - 66th STREET, SURREY, BC   |  |  |  |
|--|--|---|--|--|--|
| LEGAL DESCRIPTION :  | DESCRIPTION : LOT 5 SECTION 14                             |   | TOWNSHIP 2 PLAN NWP1442 NWD  |  |  |
| LOT INFO   |  | 3. ——W.   |  |  |  |
| TOTAL LOT AREA   |  | 37,155.7 SQFT   | 3,451.9 SQM  |  |  |
| DEDICATIONS  |  |   |  |  |  |
| NET AREA   |  | 37,155.7 SQFT   | 3,451.9 SQM  |  |  |
| ZONING   | - 1  | -   |  |  |  |
| EXISTING   |  |   | RA   |  |  |
| PROPOSED   |  | CD BASE   | D ON IB-3  |  |  |
| NCP  |  | East Newton   | Business Park  |  |  |
| ОСР  |  | Mixed En  | nployment  |  |  |
| SETBACKS   |  |   |  |  |  |
|  |  | ALLOWED   | PROPOSED   |  |  |
| NORTH - 66AVE  |  | 7.5M  | 20.59M   |  |  |
| SOUTH - NEIGHBOURING LOT   |  | 7.5M  | 19.88M   |  |  |
| JOUTH - NEIGHBOOKING   | LO I   | 7 132300  | 13.00IVI   |  |  |
| EAST - NEIGHBOURING LO   |  | 3.6M  | 3.6M   |  |  |
|  | DT   |   |  |  |  |
| EAST - NEIGHBOURING LO   | OT<br>LOT  | 3.6M  | 3.6M   |  |  |
| EAST - NEIGHBOURING LO<br>WEST - NEIGHBOURING L  | OT<br>LOT  | 3.6M<br>7.5M  | 3.6M<br>10.37M   |  |  |
| EAST - NEIGHBOURING LO<br>WEST - NEIGHBOURING L  | OT<br>LOT<br>ALLO  | 3.6M<br>7.5M  | 3.6M<br>10.37M<br>PROPOSED   |  |  |
| EAST - NEIGHBOURING LO<br>WEST - NEIGHBOURING L<br>HEIGHT<br>PROPOSED  | OT<br>LOT<br>ALLO  | 3.6M<br>7.5M  | 3.6M<br>10.37M<br>PROPOSED   |  |  |
| EAST - NEIGHBOURING LO<br>WEST - NEIGHBOURING I<br>HEIGHT<br>PROPOSED<br>SITE COVERAGE<br>PROPOSED   | ALLO ASTOREYS  | 3.6M<br>7.5M<br>WED<br>19.85 M  | 3.6M<br>10.37M<br>PROPOSED<br>19.83M   |  |  |
| EAST - NEIGHBOURING LOWEST - NEIGHBOURING LO   | ALLO 4 STOREYS  14,210.3 SQFT                              | 3.6M<br>7.5M<br>WED<br>19.85 M<br>1,320.2 SQM   | 3.6M<br>10.37M<br>PROPOSED<br>19.83M<br>38.2%  |  |  |
| EAST - NEIGHBOURING LOWEST - NEIGHBOURING LO | ALLO ASTOREYS  14,210.3 SQFT                               | 3.6M<br>7.5M<br>WED<br>19.85 M<br>1,320.2 SQM   | 3.6M<br>10.37M<br>PROPOSED<br>19.83M<br>38.2%  |  |  |
| EAST - NEIGHBOURING LOWEST - NEIGHBOURING LO | ALLO ASTOREYS  14,210.3 SQFT  CLUDING PARKING, EL          | 3.6M<br>7.5M<br>WED<br>19.85 M<br>1,320.2 SQM<br>ECTRICAL ROOM, &<br>A<br>8,792.2 SQFT  | 3.6M<br>10.37M<br>PROPOSED<br>19.83M<br>38.2%<br>ELEVATOR SHAFT<br>REA<br>816.8 SQM  |  |  |
| EAST - NEIGHBOURING LOWEST - NEIGHBOURING LO | ALLO ASTOREYS  14,210.3 SQFT  CLUDING PARKING, ELI 1       | 3.6M<br>7.5M<br>WED<br>19.85 M<br>1,320.2 SQM<br>ECTRICAL ROOM, &<br>A<br>8,792.2 SQFT<br>14,210.3 SQFT   | 3.6M<br>10.37M<br>PROPOSED<br>19.83M<br>38.2%<br>ELEVATOR SHAFT<br>REA<br>816.8 SQM<br>1,320.2 SQM                               |  |  |
| EAST - NEIGHBOURING LOWEST - NEIGHBOURING LO | ALLO ASTOREYS  14,210.3 SQFT  CLUDING PARKING, ELI 1 2 3   | 3.6M<br>7.5M<br>WED<br>19.85 M<br>1,320.2 SQM<br>ECTRICAL ROOM, &<br>Al<br>8,792.2 SQFT<br>14,210.3 SQFT<br>14,210.3 SQFT                         | 3.6M<br>10.37M<br>PROPOSED<br>19.83M<br>38.2%<br>ELEVATOR SHAFT<br>REA<br>816.8 SQM<br>1,320.2 SQM<br>1,320.2 SQM                |  |  |
| EAST - NEIGHBOURING LOWEST - NEIGHBOURING LO | ALLO ASTOREYS  14,210.3 SQFT  CLUDING PARKING, ELI 1 2 3 4 | 3.6M<br>7.5M<br>7.5M<br>WED<br>19.85 M<br>1,320.2 SQM<br>ECTRICAL ROOM, &<br>A<br>8,792.2 SQFT<br>14,210.3 SQFT<br>14,210.3 SQFT<br>14,210.3 SQFT | 3.6M<br>10.37M<br>PROPOSED<br>19.83M<br>38.2%<br>ELEVATOR SHAFT<br>REA<br>815.8 SQM<br>1,320.2 SQM<br>1,320.2 SQM<br>1,020.9 SQM |  |  |
| EAST - NEIGHBOURING LOWEST - NEIGHBOURING LO | ALLO ASTOREYS  14,210.3 SQFT  CLUDING PARKING, ELI 1 2 3 4 | 3.6M<br>7.5M<br>WED<br>19.85 M<br>1,320.2 SQM<br>ECTRICAL ROOM, &<br>Al<br>8,792.2 SQFT<br>14,210.3 SQFT<br>14,210.3 SQFT                         | 3.6M<br>10.37M<br>PROPOSED<br>19.83M<br>38.2%<br>ELEVATOR SHAFT<br>REA<br>816.8 SQM<br>1,320.2 SQM<br>1,320.2 SQM                |  |  |

|   | OCCUPANCY TYPE                                 | AREA (SQM)      | CARS PER<br>100SQM | NO. OF CARS | SAY  |
|---|--|-----------------|--------------------|-------------|------|
| L-1   | - OFFICE ACCESS                                | 99.9 SQM        | 2.5                | 3.0         | 3    |
|   | - RESTAURANT                                   | 84.5 SQM        | 3                  | 2.5         | 3    |
|   | <ul> <li>DISTRIBUTION CENTRE</li> </ul>        | 247.2 SQM       | 1                  | 2.5         | 3    |
| L-1   | <ul> <li>GENERAL SERVICES</li> </ul>           | 385.3 SQM       | 3                  | 9.6         | 9    |
| L-2   | - OFFICES                                      | 1,320.2 SQM     | 2.5                | 33.0        | 33   |
| L-3   | - OFFICES                                      | 1,320.2 SQM     | 2.5                | 33.0        | 33   |
| L-4   | - OFFICES                                      | 1,020.9 SQM     | 2.5                | 25.5        | 26   |
|   | TOTAL NO. OF PARKING RE                        | QUIRED          |                    |             | 110  |
|   | SURFACE PARKING PROV                           | IDED            |                    |             | 20.0 |
| UNDERGROUND PARKADE PROVIDED                |  |                 |                    | 95.0        |      |
| N   | D. OF PARKING PROVIDED AT S<br>PARKADE LEVEL 1 | URFACE AND      |                    | 115.0       |      |
|   | NO OF SMALL CAR SPA                            | CES             |                    | 24          | 21%  |
| DAI   | VING SDACES FOR REDSON WIT                     | TH DISABILITIES | REQ                | UIRED       | 2    |
| PARKING SPACES FOR PERSON WITH DISABILITIES |  | PRO             | VIDED              | 3           |      |





MIXED USE INDUSTRIAL DEVELOPMENT 15200 - 68 AVENUE, SURREY, BC

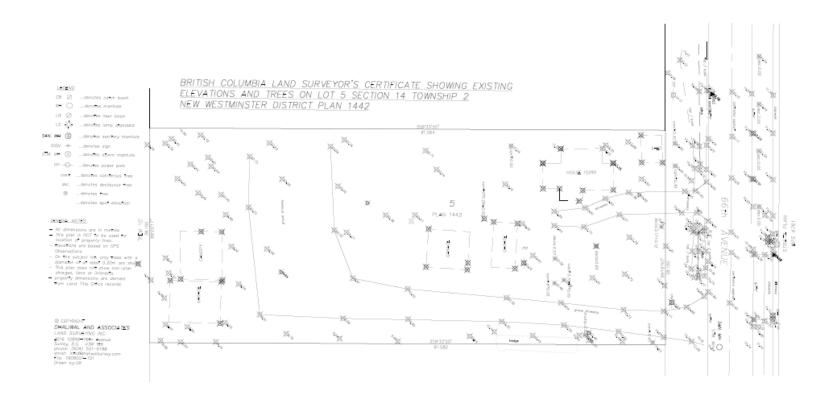
KULJIT MINHAS EMPRE PARK INC. 8611 - 162A STREET, SURREY,BC

|                | N G Y Z                |
|----------------|------------------------|
| OWN IS         | Contract of the second |
| mic 4          | 11/2                   |
| THE ST.        | Lat and                |
| 200 %4,906 111 |                        |
| 54 AF 801      |                        |
| HEE MILE       | 07/19/2022             |

07/19/2022

PROJECT DATA

| there is |   |
|----------|---|
| A-002    | J |
|          |   |









MIXED USE INDUSTRIAL DEVELOPMENT 15290 - 96 AVENUE, SURREY,BC

NAME: KULJIT MINHAS EMPIRE PARK INC. 6611 - 152A STREET, SURREY,BC





SURVEY PLAN

A-003 J

SURVEY PLAN
A-003 SONE: HIP\*+16F







200-10851 SHELLSRODGE WAY RICHBOND, SRITISH COLLARIEA CANADA VEX 2869 T (BDG)284-5136 F (BDG)284-5131 Lofa@dTanahitestane.ca

MIXED USE INDUSTRIAL DEVELOPMENT 15290 - 68 AVENUE, SURREY, BC

KULJIT MINHAS EMPRE PARK INC. 6611 - 152A STREET, SURREY,BC

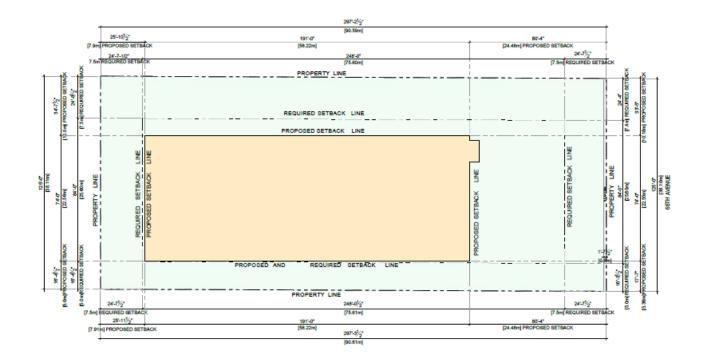
# CONTROL TO SERVICE STATE OF THE SERVICE STATE STATE STATE STATE STATE ST

00 No. 54 TO 100 TE

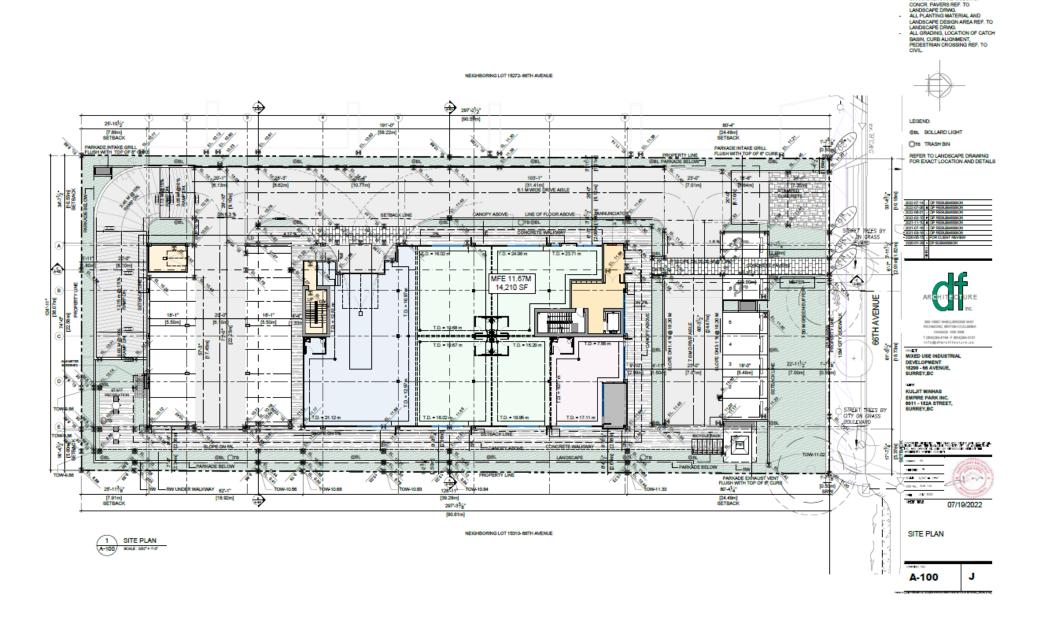
07/19/2022

BASE PLAN

| DEMEND NO. |   |
|------------|---|
| A-004      | J |

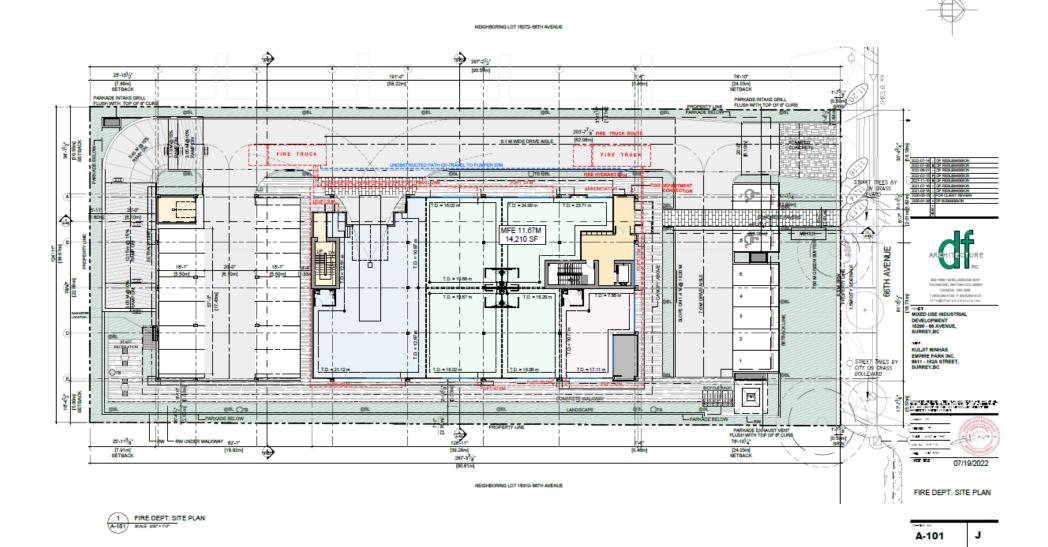


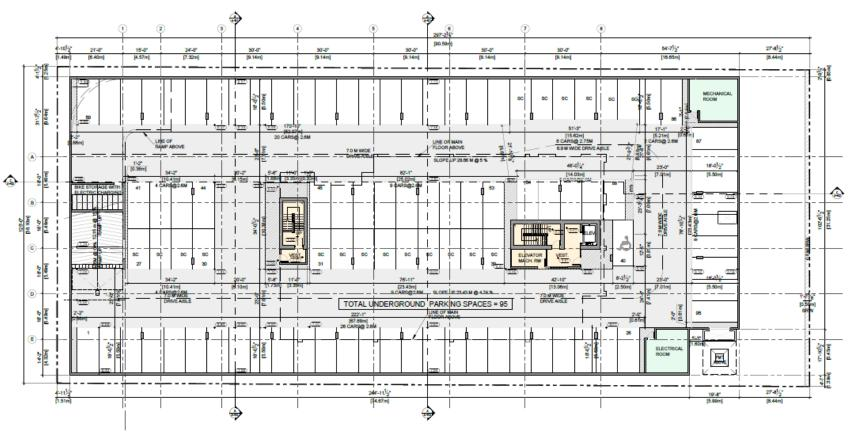





NOTES:

CHARACTERS AND COLOR OF











200-10801 SHELLSREDDIE WAY RICHBORD, BRITISH COLLARBA CANADA VEX.200 T (BD4)284-6194 F (BD4)284-6121

MIXED USE INDUSTRIAL DEVELOPMENT 15290 - 66 AVENUE, SURREY,BC

KULJIT MINHAS EMPRE PARK INC. 6611 - 152A STREET, SURREY,BC



00000 P5

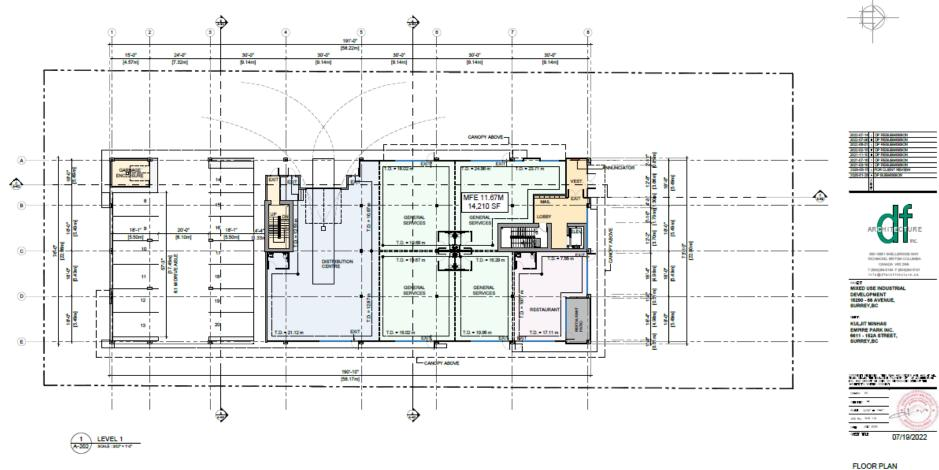
1965 BIG

07/19/2022

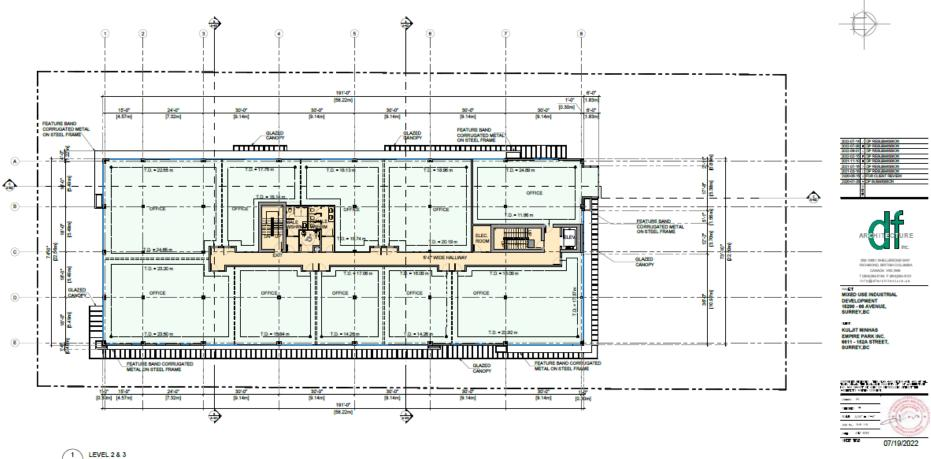
PARKADE PLAN

A-201 J





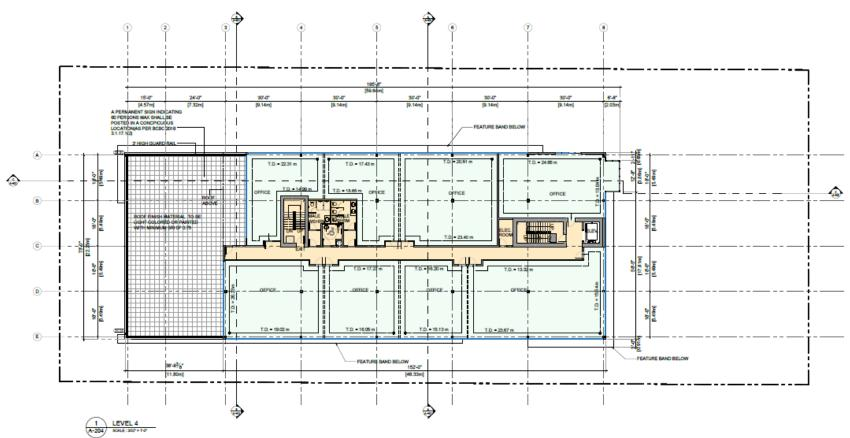
| Desirated NET |   |
|---------------|---|
| A-202         | J |
|               |   |



1 LEVEL 2 & 3 A-203 SOUS: 3027 + 147

FLOOR PLAN

J A-203









MIXED USE INDUSTRIAL DEVELOPMENT 15290 - 66 AVENUE, SURREY,BC

KULJIT MINHAS EMPIRE PARK INC. 6611 - 152A STREET, SURREY,BC

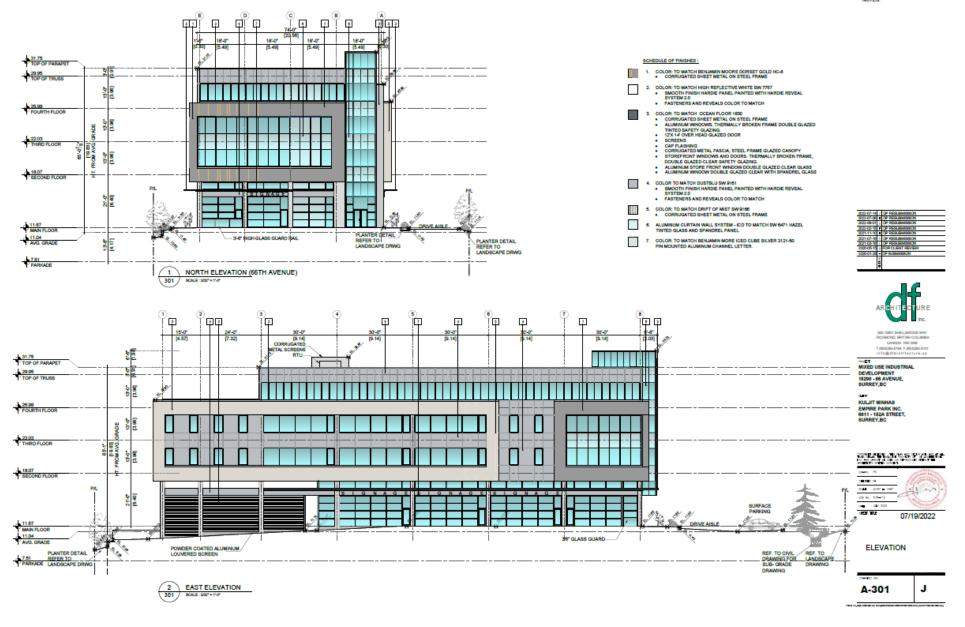
COLUMN TO STATE OF THE STATE OF MA 1/10' - 1-11 200 No. 10 No. 04E NC 100

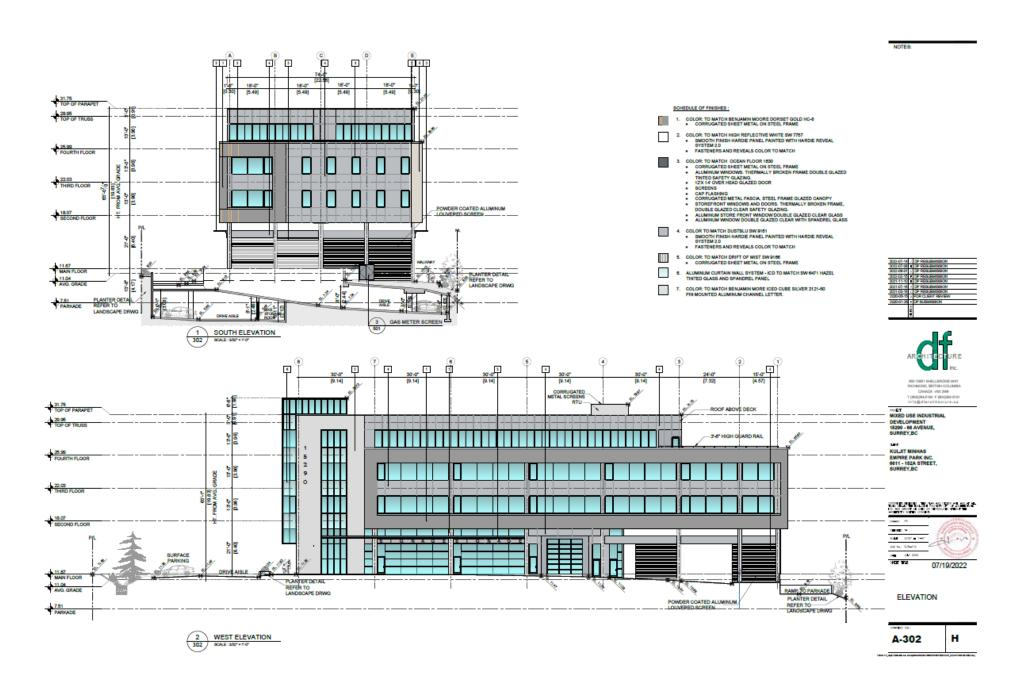
07/19/2022

FLOOR PLAN

J A-204

INTER.









|            | × | · · · · · · · · · · · · · · · · · · · |
|------------|---|---------------------------------------|
| 2020-01-20 | - | OP SUSWINGSON                         |
| 2000-05-15 | , | FOR CLIENT REVIEW                     |
| 2021-03-10 | Ξ | OF PROLEOGRAPHICAL                    |
| 2021-07-16 | 1 | OP REGUENISMON                        |
| 3001-11-10 |   | OF RESILENCESORON                     |
| 3000-00-05 | r | OP PROLEOMISSION                      |
| 3000-09-01 |   | OF REGULERICISMON                     |
| 3033-63-08 | • | OP REGILERINGSOCK                     |



SSD TISSES SHELLIARDON WAY RECHESTED BRITISH COLLAMBIA CANACIA WISCISSE F (REC)AND THE F (ROCON) OCC.

MIXED USE INDUSTRIAL DEVELOPMENT 15290 - 68 AVENUE, SURREY,BC

KULJIT MINHAS EMIRIE PARK INC. 6611 - 162A STREET, SURREY,BC

# COLUMN STATES

2000 PA 1010 P 2010 1 100 2010 1 100 PA

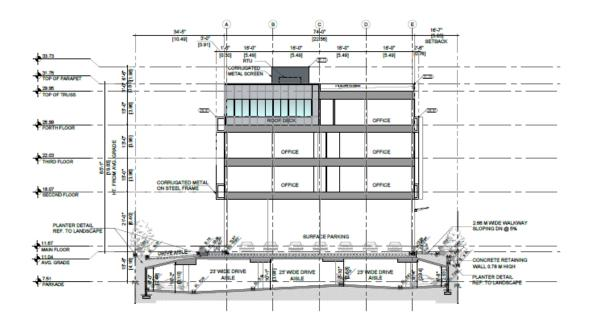
07/19/2022

STREETSCAPE

A-303 J

14'-7" **⊕**33.73 923 RTU-CORRUGATED METAL SCREEN <u>/855</u>0 æ OFFICE OFFICE PORTH FLOOR OFFICE OFFICE CORRUGATED METAL ON STEEL FRAME OFFICE OFFICE SECOND FLOOR GLAZED CANOPY. GLAZED CANOPY 3'-3" 2.68 M WIDE WALKWAY SLOPING DN @ 5% SLOPE 3:1 MAIN FLOOR 23 WOE DRIVE - Q CONCRETE RETAINING WALL 0.90 M HIGH 23' WIDE DRIVE PLANTER DETAIL \_\_\_\_\_ REF. TO LANDSCAPE PLANTER DETAIL REF. TO LANDSCAPE PARKADE

1 SECTION A A-401 SOUS:300"+10"





NOTES:



RICHIDAD, BRITISH COLLMBA CANADA VEX 2008 T (EDE)284-5194 F (EDE)284-5121 Infe@dfanshitesture.co

MIXED USE INDUSTRIAL DEVELOPMENT 15290 - 68 AVENUE, SURREY,BC

KULJIT MINHAS EMPIRE PARK INC. 6611 - 152A STREET, SURREY,BC

#### COLUMN STATES

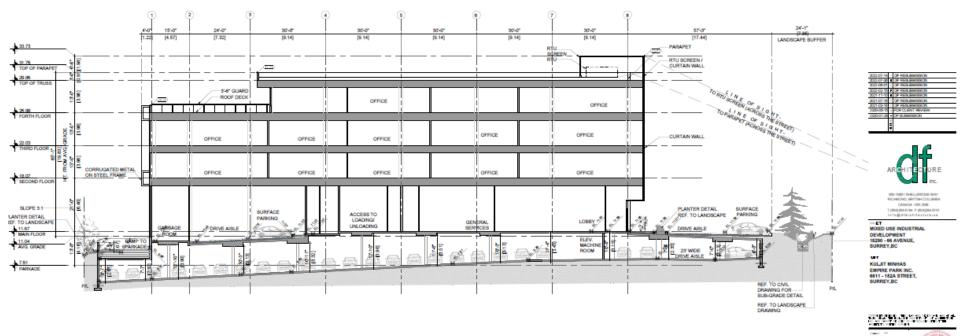
SHIPPER N. NOME AND A THIC OF THE

07/19/2022

SECTIONS

J A-401





1 SECTION C A-402 SOLE: 300"+1-0" COMMENT OF STREET

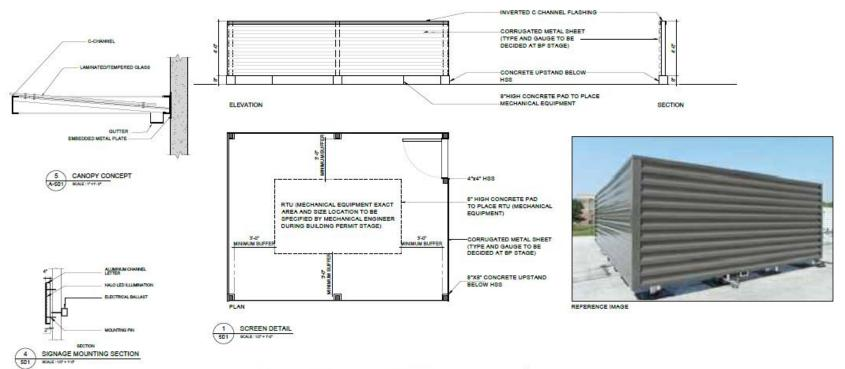
200 No. 0.45-112

07/19/2022

SECTION

A-402 J









MIXED USE INDUSTRIAL DEVELOPMENT 15290 - 68 AVENUE, SURREY,BC

REFERENCE IMAGE -METAL MESH


KULJIT MINHAS EMMRE PARK INC. 6611 - 182A STREET, SURREY,BC





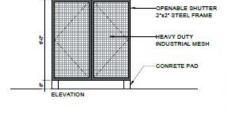
DETAILS

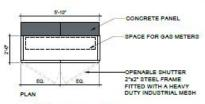
| control no. |      |  |
|-------------|------|--|
| A-501       | J    |  |
|             | - 10 |  |













## PLANT SCHEDULE-14 REPLACEMENT TREES REQUIRED M2 JOB NUMBER: 19 062 KEY GTY BOTANICAL NAME COMMON NAME PLANTED SIZE / REMARKS PLANTED SIZE / REMARKS 8888 B

ACER RUBRUH BOMIALL! ACER TRUBGATUM PACIFIC SUBET CHANAECYPARIS NOOTKATENES JEELEP FASUS SYLVATICA DANYCKI GOLD LIGHDAHBAR STYRAGIFLIA WORPLESDON PICEA OMORIKA

ZELKOVA SERBATA MUSASHINO

COLUMNAR BOHNALL HAPLE PACIFIC SURET HAPLE JUBILIE ALASKAN CEDAR GOLDEN FASTIGIATE DIECH MORPLESDON SHEET GUM SERBIAN SPRUCE DHARE SAMLEAF ZELEOVA

6CH CAL: L8M 5TD: B4B SCM CAL-LEH STD: B4B SZM HT, B4B 6CH CAL; L2M STD; B4B 6CH CAL, 2H STD, BIB SOMET: BUB SCM CALLISM STD: B4B

NOTES, \* PLANT SIZES IN THE LIST ARE SPECIFED ACCORDING TO THE BC LANDSCAFE STANDARD, LOTTED EXTICAL CONTAINER SIZES SPECIFED AS FER CITIA STANDARD, BOTH FLANT SIZE ARE CONTAINER SIZE ARE THE RIPHARD ACCEPTABLE SIZES, \* PRITHER TO SPECIFICATIONS FOR METHED CONTAINER SIZE ARE THE MOSCOPIETH AND FOR THE AREA TO STANDARD AND THE SIZE AND THE SIZE AND THE AREA TO STANDARD AND THE AREA STANDARD AND TRANSCAFE ANGINED TO SOURCE OF SPIFILY, AREA OF SEARCH TO INCLIDE LANDSCAFE ANGINED AN SIZE ANGINED AND THE AREA STANDARD AND TRANSCAFE ANGINED THE AREA STANDARD AND THE AREA STANDARD SENTIMENTS. OR THAT HAVE AN APPROVAL FROM THE LANDSCAFE ANGINED THE AREA STANDARD AND THE AREA STANDARD SENTIMENTS AND THE AREA STANDARD AND THE LANDSCAFE ANGINED THE AREA STANDARD AND THE

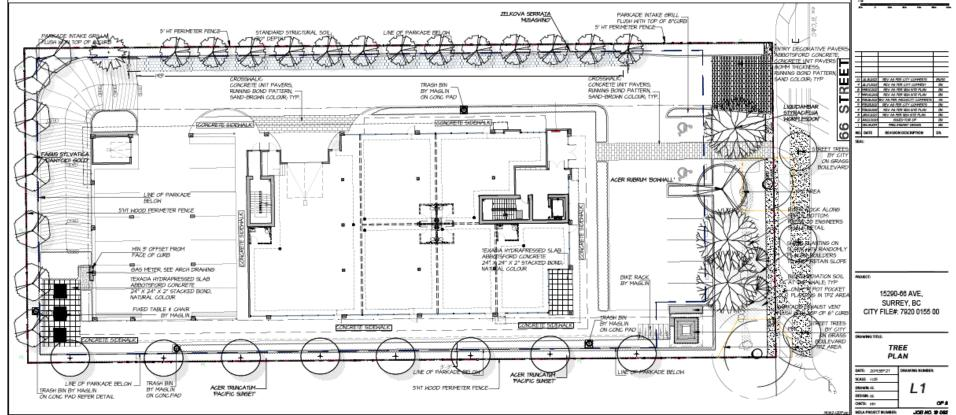
ALL PLANT MATERIAL MUST BE PROVIDED FROM CERTIFIED DISEASE FREE NURSERY. PROVIDE CERTIFICATION UPON REQUEST.

Copyright reserved. This drawing and design is the reporty of NC Landscape Architects and may not be



#220 - 26 Lorne Mews New Westminster, British Columbia V3M 31.7 Tes: 504.553.0044 Pax: 504.553.0045 Email: office@m2la.com

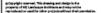




| PLANT              | SCHEDULE                      |                             | M2 JOB NUMBER: 19 062  |
|--------------------|-------------------------------|-----------------------------|------------------------|
| KEY QTY            | BOTANICAL NAME                | COMMON NAME                 | PLANTED SIZE / REMARKS |
| SHFUB              |                               |                             |                        |
| (B) 56             | ARBUTUS UNBOO COMPACTA        | COMPACT STRAMBERRY BUSIL    | 13 POT: 80CH           |
| 66 24              | BUXUS SEMPERVIRENS            | COMMON BOXMOOD              | €3 FOT                 |
| Ø 39               | CORNUS SERICEA "LAVIRAMEA"    | YELLOHIMG DOSWOOD           | 42 POT; 500M           |
| S 12               | CORNUS STOLONIFERA            | poswbop                     | 4 POT-SOCH             |
| 8 22               | OSHARTHUS BURKHOODII          | FALSE HOLLY, FRASRANT WHITE | 12 Pot                 |
| 8 6                | PIERIS JAPONICA TEMPLE BELLS! | PIERIS                      | ●3 POT(506H            |
| 80033000E895       | PRUNUS LUSITANICA             | PORTUGESE LAUREL            | 48 POT: 400M           |
| S 20               | ROSA BONCA MEDILAND           | BORICA HEIDLAND ROSE, MIK   | ■2 Pot-4ocH            |
| S 34               | ROSA WHITE HEIDLAND           | WHITE HEIDLAND ROSE         | ■2 POT, 40CH           |
| SK 122             | VIBURIUM DAVIDII              | DAVID'S VIBURIUM            | 42 POT: 300M           |
| eri766             |                               |                             |                        |
|                    | FESTICA OVINA GLAUCA          | BLUE FESCUE                 | #I POT                 |
| 27                 | JUNICUS EFFUSUS               | COMMON RUSH                 | 4) POT HEAVY           |
| 8 7                | SCIRPUS HICROCARPUS           | SHALL FLOMERED BULLFUSH     | 4) POT: HEAVY          |
| 0 T T T            |                               |                             |                        |
|                    | ARCTOSTAPHITLOS UVA-URSI      | KNHKNHKK                    | 4 POT; 200M            |
| (A) 286<br>(A) 133 | PACHYSANDRA TERMHALIS         | JAPANESE SPURSE             | I POT: BCM             |

Notes, \* PLANT SIZES IN THE LIST ARE SPECIFIED ACCORDING TO THE BC LANDSCAPE STANDARD, LAREST EXITION, CONTAINER SIZES SPECIFIED AS PER CHILD ASSISTANCES. BOTH FLANT SIZE AND CONTAINER SIZES ARE THE HIRMAN ACCEPTAGE SIZES. \* REFER TO SPECIFICATIONS FOR DEFINED CONTAINER PROSCRETED AND OTHER PLANT IN THE MEMBER AND STANDARD AND OTHER PLANT SIZES AND OTHER PLANT AND ACCEPTAGE SIZES. \* REPORT AS SOME OF SPECIFICATION FOR DEFINITION OF SEARCH TO INCLUDE LOADS AND AND PROSENT VALLEY. \* SUSTEMINIONS CHARLEST THE APPROVAL FOR SEARCH SIZES AND SEASON OF THE MEMBER VALLEY. \* SUSTEMINIONS CHARLEST THE RESIDENCE PLANT IN THE LANDS AND SEASON OF THE SEASON OF THE MEMBER SIZES AND SEASON OF THE PLANT SEASON OF THE SEASO

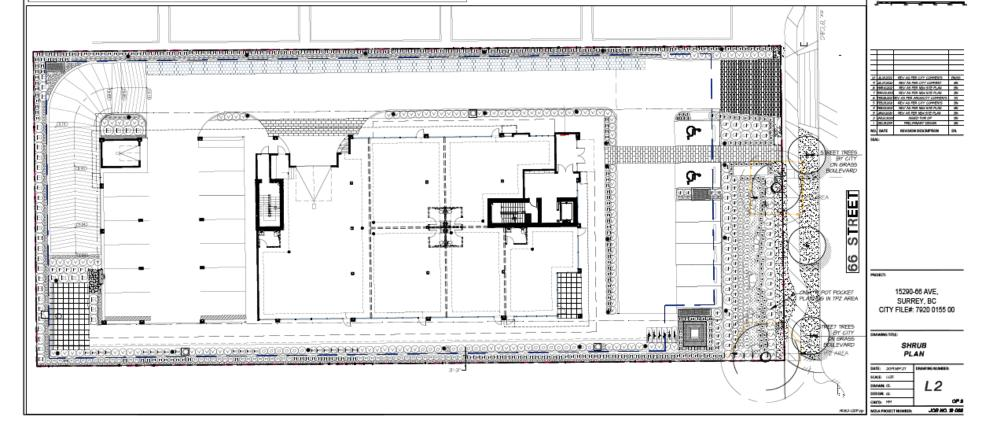
ALL PLANT MATERIAL MUST BE PROVIDED FROM CERTIFIED DISEASE FREE NURSERY. PROVIDE CERTIFICATION UPON REQUEST.

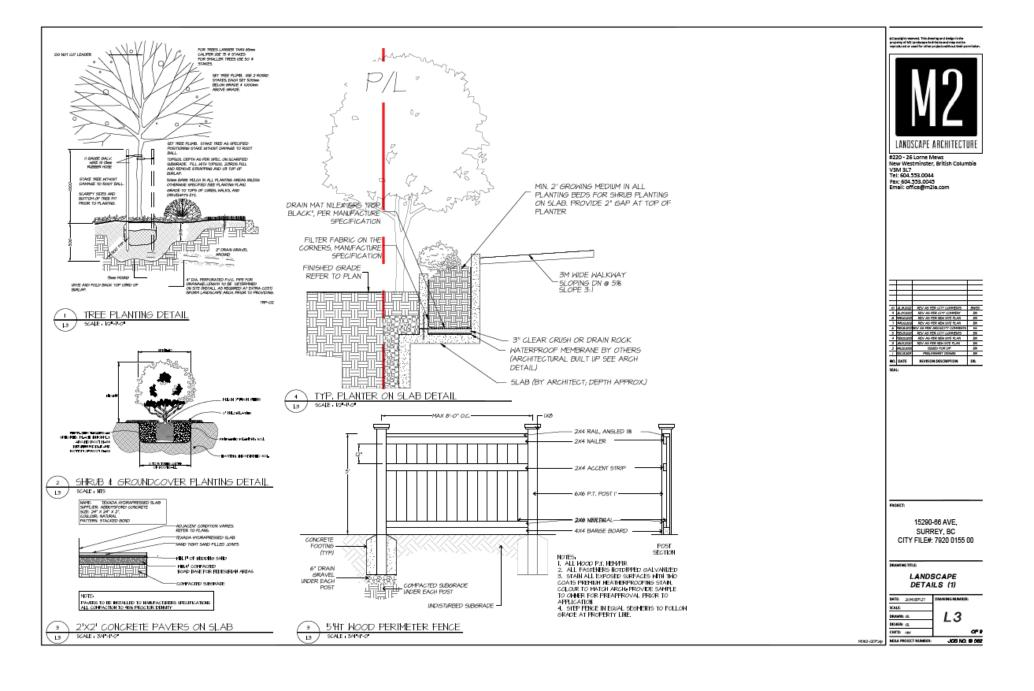





#220 - 26 Lorne Mews New Westminster, British Columbia V3M 3.7 Tel: 604.553.0044 Fax: 604.553.0045 Email: office@m2la.com









@ MAGLIN

TRASH CONTAINER

NOTE: TRASH BIN INSTALLATION ON CONCRETE PAD AS PER MANUFACTURES DETAILS/ SPECS

4° THICK CONCRETE PAD

RANNED EARTH

4" THICK COMPACTED GRANLAR DAGE


TRASH PAD DETAIL

VB = 1-0

BY MAGLIN

(BI)

LSI MTR-0200-00016



PAVERS.

Пиз Веррию ями

COMPACTED SUBSPACE

(131 ) SCALE 11/2-1-0\*










ITS
PROMERS TO HE RETALLED TO HAMPACTRIBLES SPECIFICATIONS
USE ROLLAND PRAMES-COLOUR TO BE SELECTED
BY CHARE.
ALL COMPACTION TO 48% PROCESS DENSITY


CONCRETE UNIT PVAERS

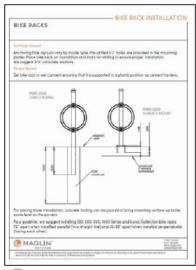
NOTE:
ALL LIGHTINGS NEEDS,
SPECS AND
INSTALLATION
TO BE CONFIRMED
WITH ELECTRICAL
CONSULTANTS; REFER
ELECTRICAL
DRAMINGS











BIKE RACKS INSTALLATION GUIDE

BY MAGLIN

Capelight reserved. This deading and design is the reperty of MI tandesque Authorization and may not be



#220 - 26 Lorne Mews New Westminster, British Columbia V3M 3L7 Tel: 604.553.0044 Pax: 604.553.0045 Email: office@m2la.com

| ю. | DATE           | REVISION DESCRIPTION           | DR.   |
|----|----------------|--------------------------------|-------|
| Γ  | DC:0304        | PROLIFERANTY CHINAN            | No.   |
| 1  | PALIZZON       | BESTEP FOR DP                  | Ē     |
| 8  | A6/12/00       | ARV AS PER IEM SITE PLAN       | -85   |
| 4  | VERCULED       | REV AS FER HEN SITE RUAN       | .00   |
| 5  | 100,25302      | REV AS FER CITY CORNENTS       | .5%   |
| ٠  | WILE-EUR       | WIV AS FIRE ARCHITETY COMMITTE | .00   |
| 3  | <b>WASSESS</b> | REV AS FER HEN SITE FLAN       | 25    |
| s  | MILLOUGH       | ARM AS FEEL MEN SIZE FLAX      | .895  |
| 4  | ALC:UNK        | REV AS FER CITY COMMENT        | .DN   |
| ю  | ALR2007        | REV AS FER CITY CONNENTS       | 59100 |
| _  | -              |                                |       |
| =  | -              |                                |       |
| _  | -              |                                |       |
| _  | -              |                                | -     |
|    |                |                                |       |

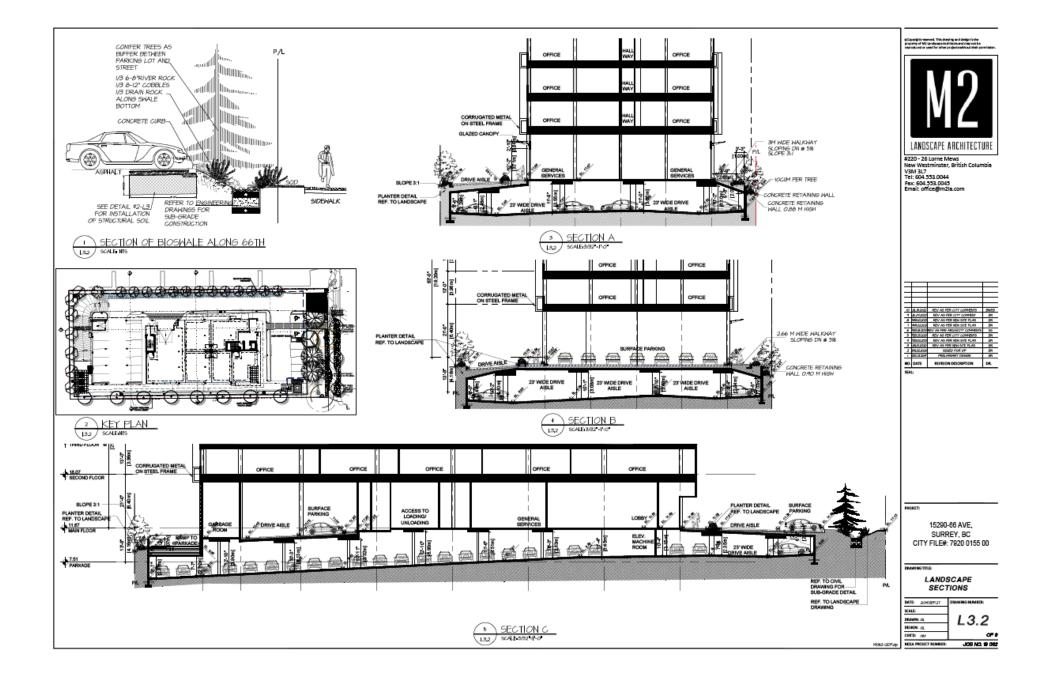
DOMET:

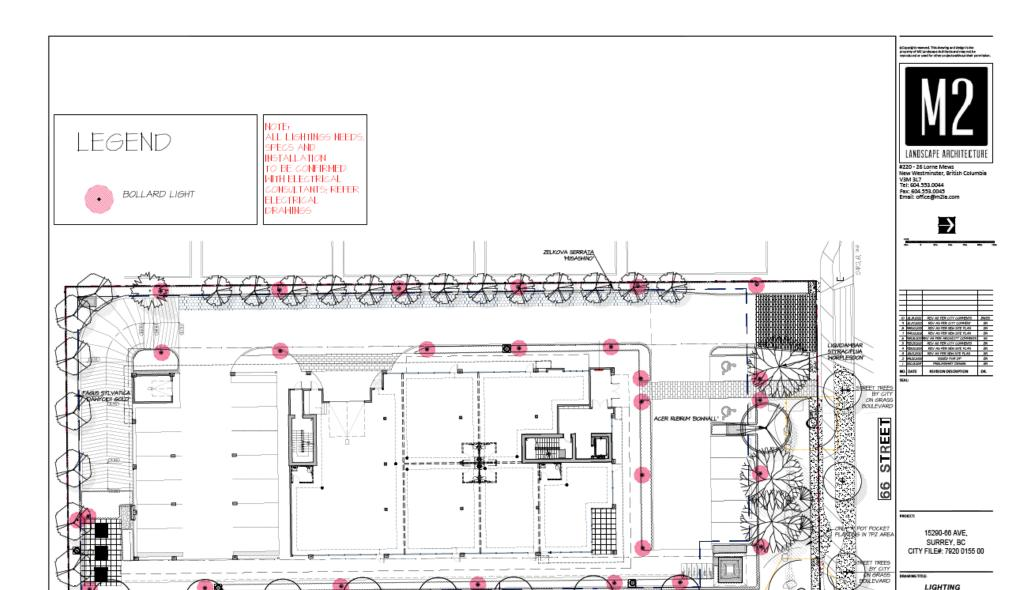
15290-86 AVE, SURREY, BC CITY FILE#: 7920 0155 00

EANING TITLE

LANDSCAPE DETAILS (2)

| нова-аргир | HOLA PROJECT NUMBER: | JOB NO. 19 0    |
|------------|----------------------|-----------------|
|            | CHECK MAY            | OF              |
|            | DESIGNI (IL          |                 |
| _          | DRAWN: 4L            | L3.1            |
| 2          | SCALE                |                 |
|            | DATE: 2016/07/27     | CRAWING MANAGE: |
| 1          |                      |                 |





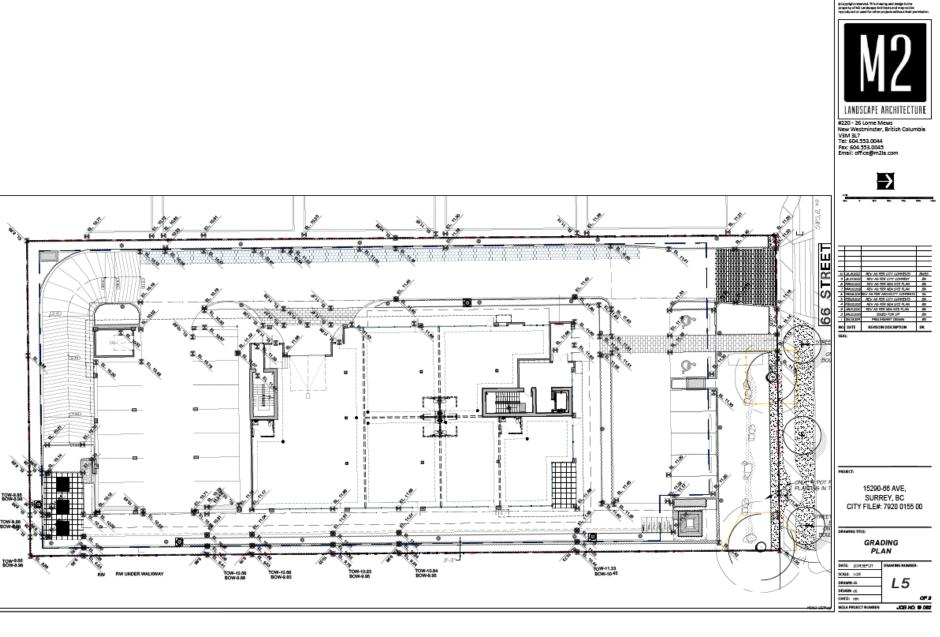
ACER TRUNCATUM-PACIFIC SUNSET

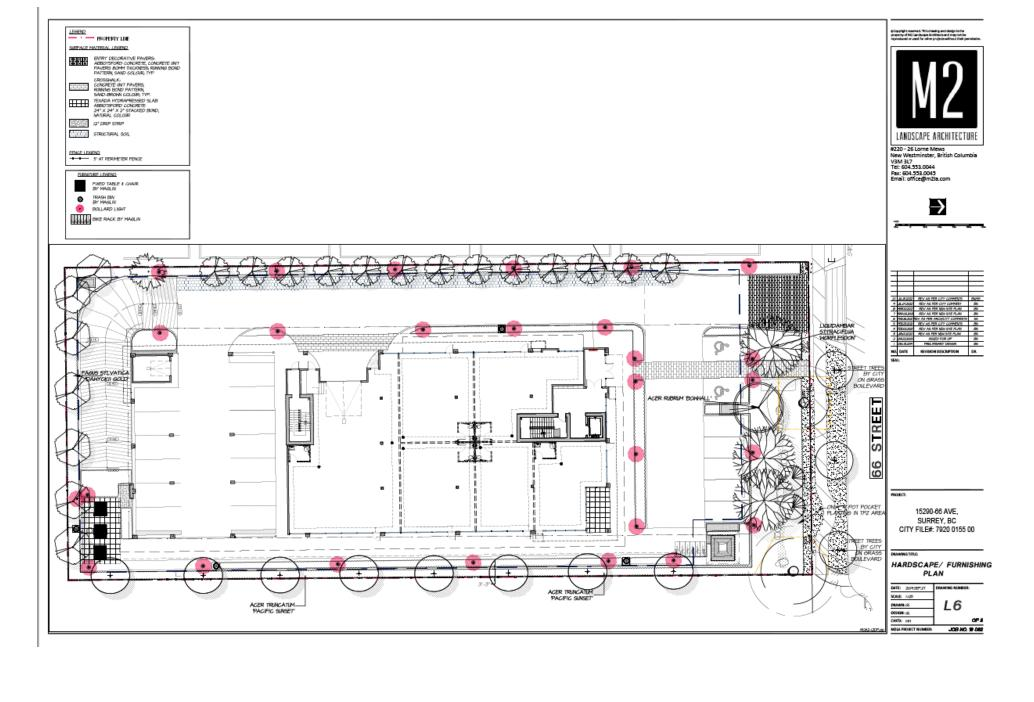
LIGHTING PLAN

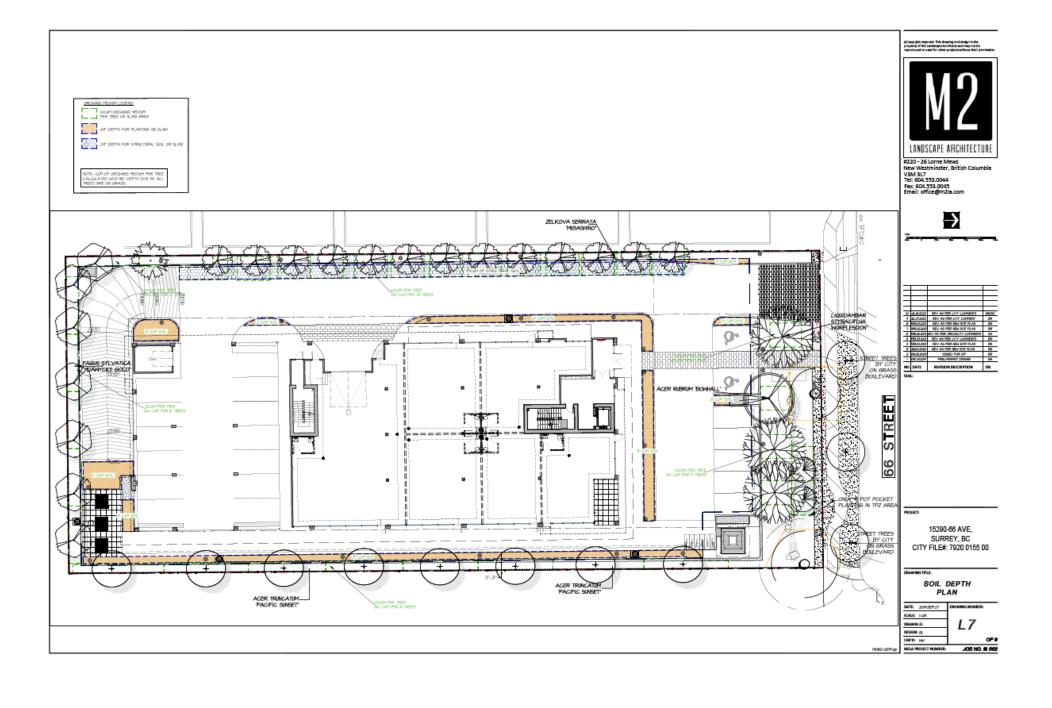
L4 JOB NO. 19 082

DATE 2016/95/27 SCALE: ASS

DRAWN:SL









# APPENDIX II INTER-OFFICE MEMO

**TO:** Manager, Area Planning & Development

- South Surrey Division

**Planning and Development Department** 

FROM: Acting Development Services Manager, Engineering Department

DATE: April 04, 2022 PROJECT FILE: 7820-0155-00

RE: Engineering Requirements (Commercial/Industrial)

Location: 15290 66 Avenue

#### **REZONE**

#### Property and Right-of-Way Requirements

Register o.5 m Statutory Right-of-Way (SRW) along 66 Avenue frontage

#### **Works and Services**

- Construct south side of 66 Avenue.
- Construct storm, sanitary, and water service connections.
- Construct drainage mitigation features as determined through detailed design.
- Conduct Fire Flow analysis to determine the required upsizing of water mains.
- Register applicable restrictive covenants on title.

A Servicing Agreement is required prior to Rezone.

#### **DEVELOPMENT PERMIT**

There are no engineering requirements relative to issuance of the Development Permit, other those stated above.

Jeff Pang, P.Eng.

Acting Development Services Manager

AY

## **Tree Preservation Summary**

Surrey Project No: 20-0155-00

Address: 15290-66 Avenue, Surrey, BC

Registered Arborist: Jeff Ross #PN-7991A & Rhythm Batra PN-8932A

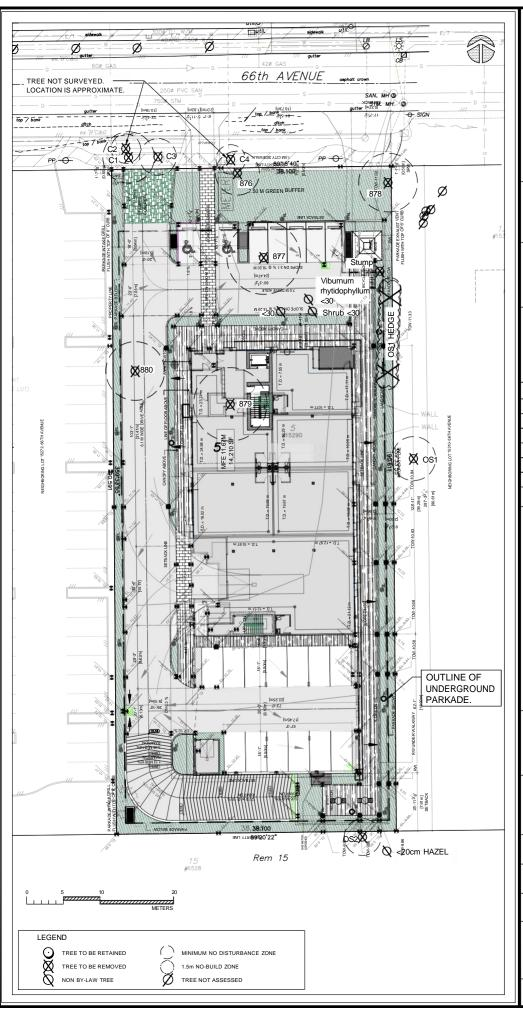
| On-Site Trees  | Number of Trees |
|--|-----------------|
| Protected Trees Identified   |                 |
| (on-site and shared trees, including trees within boulevards and proposed streets  | 9               |
| and lanes, but excluding trees in proposed open space or riparian areas)   |                 |
| Protected Trees to be Removed  | 9               |
| Protected Trees to be Retained   | 0               |
| (excluding trees within proposed open space or riparian areas)   | 0               |
| - Alder & Cottonwood Trees Requiring 1 to 1 Replacement Ratio  0 X one (1) = 0  - All other Trees Requiring 2 to 1 Replacement Ratio  9 X two (2) = 18 | 18              |
| Replacement Trees Proposed   | 35              |
| Replacement Trees in Deficit   | 0               |
| Protected Trees to be Retained in Proposed [Open Space / Park/ Riparian Areas]   | NA              |

| Off-Site Trees   | Number of Trees |
|--|-----------------|
| Protected Off-Site Trees to be Removed   | 2               |
| Total Replacement Trees Required:  |                 |
| <ul> <li>Alder &amp; Cottonwood Trees Requiring 1 to 1 Replacement Ratio</li> <li>0 X one (1) = 0</li> </ul> | 4               |
| - All other Trees Requiring 2 to 1 Replacement Ratio   |                 |
| 2 X two (2) = 4  |                 |
| Replacement Trees Proposed   | NA              |
| Replacement Trees in Deficit   | NA              |

| Summary report and plan prepared and submitted by: Mike Fadum and Associates Ltd. |                     |  |  |  |
|---|---------------------|--|--|--|
| Signature of Arborist:  | Date: July 19, 2022 |  |  |  |







#### MIKE FADUM AND ASSOCIATES LTD. VEGETATION CONSULTANTS

#105, 8277 129 St.
Surrey, British Columbia
V3W 0A6
Ph: (778) 593-0300
Fax: (778) 593-0302
Email: mfadum@fadum.ca

CLIENT

FILE NO.

PROJECT TITLE

TREE PRESERVATION
AND PROTECTION PLAN

15290 66 AVENUE SURREY, B.C.

### 

SHEET TITLE

T1 - TREE PRESERVATION AND REMOVAL PLAN

© Copyright Reserved. This drawing and design is the property of Mike Fadum and Associates Ltd. and may not be reproduced or used for other projects without their permission.

DRAWN

MK

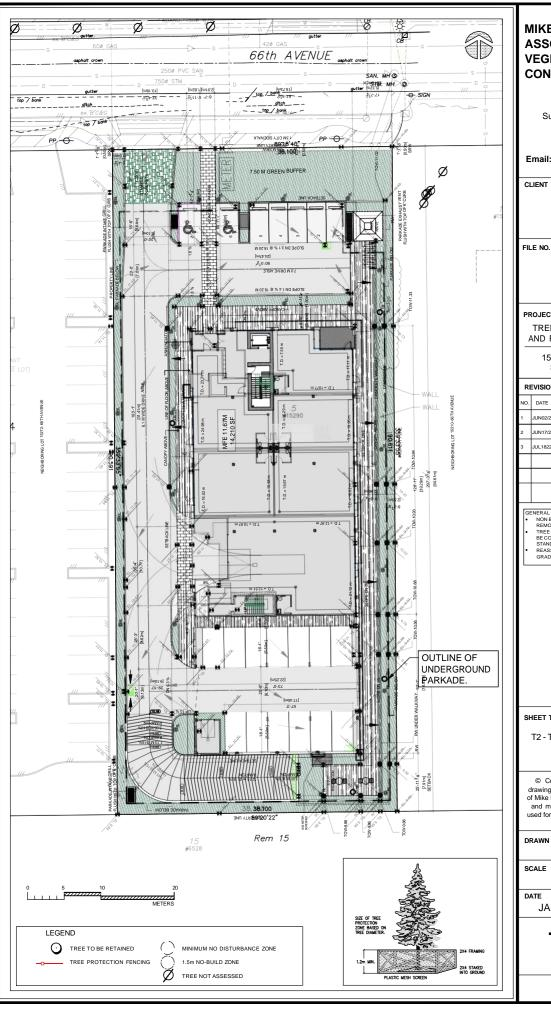
SCALE

AS SHOWN

ATE

JANUARY 2, 2020

SHEET 1 OF 2



#### **MIKE FADUM AND ASSOCIATES LTD. VEGETATION CONSULTANTS**

#105, 8277 129 St. Surrey, British Columbia V3W 0A6 Ph: (778) 593-0300 Fax: (778) 593-0302 Email: mfadum@fadum.ca

PROJECT TITLE

TREE PRESERVATION AND PROTECTION PLAN

> 15290 66 AVENUE SURREY, B.C.

| RI  | REVISIONS: |    |                |  |
|-----|------------|----|----------------|--|
| NO. | DATE       | BY | REVISION       |  |
| 1   | JUN02/22   | мк | SITE PLAN      |  |
| 2   | JUN17/22   | мк | UPDATED SURVEY |  |
| 3   | JUL1822    | мк | SITE PLAN      |  |
|     |            |    |                |  |
|     |            |    |                |  |

- GENERAL NOTES:

  NON BY-LAW TREES HAVE BEEN REMOVED FROM THE PLANS.

  TREE PROTECTION FENCING SHALL BE CONSTRUCTED TO MUNICIPAL STANDARDS.

  REASSESS TREES WITH LOT GRADING PLANS.

SHEET TITLE

T2 - TREE PROTECTION PLAN

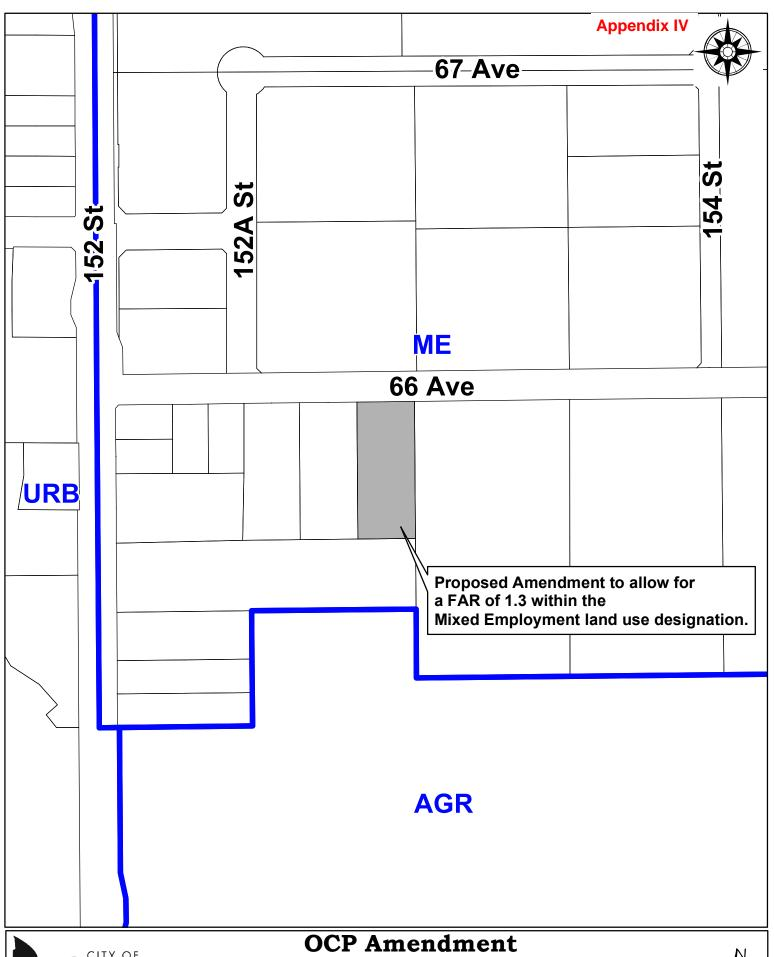
© Copyright Reserved. This drawing and design is the property of Mike Fadum and Associates Ltd. and may not be reproduced or used for other projects without their permission.

DRAWN

MK

AS SHOWN

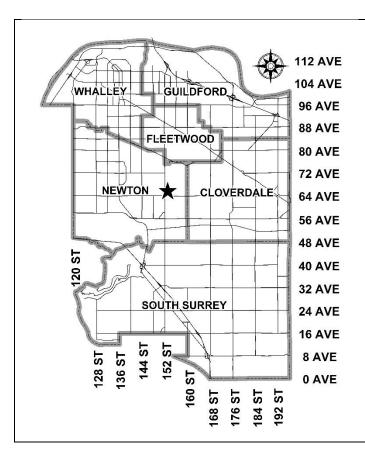
JANUARY 2, 2020





Proposed Amendment to allow for a FAR of 1.3 within the Mixed Employment land use designation.





City of Surrey PLANNING & DEVELOPMENT REPORT Application No.: 7920-0155-00

Planning Report Date: June 13, 2022

#### **PROPOSAL:**

- OCP Amendment to allow a FAR of 1.3 within the Mixed Employment land use designation
- **Rezoning** from RA to CD (based on IB-3)
- Development Permit

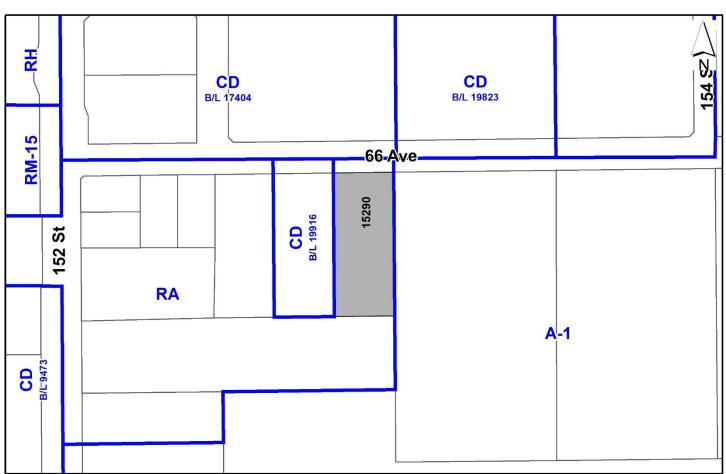
to permit the development of a 4,481 square metre business park building.

LOCATION: 15290 - 66 Avenue

**ZONING:** RA

**OCP DESIGNATION:** Mixed Employment

NCP DESIGNATION: Business Park



#### **RECOMMENDATION SUMMARY**

• The Planning & Development Department recommends that this application be referred back to staff in order to work with the applicant to increase the percentage of Floor Area Ratio (FAR) designated for industrial uses within the proposed mixed-use building.

#### DEVIATION FROM PLANS, POLICIES OR REGULATIONS

• The proposal does not comply with the "Mixed Employment" land use designation in the Official Community Plan (OCP).

#### RATIONALE OF RECOMMENDATION

- The proposal does not comply with the Mixed Employment designation in the Official Community Plan (OCP).
- The "Mixed Employment" land use designation in the Official Community Plan (OCP) is intended to support a mix of industrial, commercial, business and office uses that are not suited for locations within Town Centres. Approval of this application may lead to more requests for similar Official Community Plan (OCP) amendments which will increase the amount of office space within the interior of the East Newton Business Park at the expense of lands available for industrial development. Further requests for density increases to accommodate office space may result in future office space being pulled from out of the Newton Town Centre.
- Development Application No. 7919-0347-00 received Third Reading on February 14, 2022 proposing an OCP Amendment to allow an FAR of 1.3 within the Mixed Employment designation for a site within the East Newton Business Park. Development Application No. 7919-0347-00 was on the edge of the business park along 152 Street which is an arterial road. The subject site is located on the interior of the East Newton Business Park and fronts 66 Avenue which is a local road standard.
- The proposed development includes a single industrial unit on the 1<sup>st</sup> level that amounts to 5% of the total FAR proposed on the subject site, with the remaining 95% of the FAR comprised of office space, general service uses and restaurant. Staff view the Newton Town Centre as a more appropriate location for larger office developments with the East Newton Business Park as an ideal location to provide a mix of industrial development alongside office space.
- Staff have requested the applicant provide a larger percentage of industrial uses to support the proposed density increase on the subject site.

#### RECOMMENDATION

The Planning & Development Department recommends that this application be referred back to staff to work with the applicant to increase the percentage of Floor Area Ratio (FAR) designated for industrial uses within the proposed mixed-use building.

#### SITE CONTEXT & BACKGROUND

| Direction                 | <b>Existing Use</b>       | NCP Designation | Existing Zone        |
|---------------------------|---------------------------|-----------------|----------------------|
| Subject Site              | Single family dwelling    | Business Park   | RA                   |
| North (Across 66 Avenue): | Business Park<br>building | Business Park   | CD (Bylaw No. 17404) |
| East:                     | Single family dwelling    | Business Park   | A-1                  |
| South                     | Single family dwelling    | Business Park   | RA                   |
| West:                     | Surface parking lot       | Business Park   | CD (Bylaw No. 19916) |

#### **Context & Background**

- The subject site is approximately 0.35 hectares in size located at 15290 66 Avenue.
- The subject property is designated as "Mixed Employment" in the Official Community Plan (OCP) and designated as "Business Park" in the East Newton Business Park Neighbourhood Concept Plan (NCP). The subject site is currently zoned One-Acre Residential (RA) Zone.
- The East Newton Business Park NCP area is approximately 38 hectares (94.5 acres) in size. It is bounded by 152 Street to the west and the Agricultural Land Reserve ("ALR") to the north, east, and south. Major east-west streets that run through the plan area include 68 Avenue and 66 Avenue. This NCP was planned to support employment lands and is designated predominantly "Business Park". The NCP envisioned low-impact business park uses such as high-tech industries, development companies, light industrial/manufacturing, and corporate head offices.
- The East Newton Business Park NCP was amended on March 9, 2020, to replace the "Live & Work (of future business park)" designation with "Business Park". This included sites south of 66 Avenue. The NCP Amendment was proposed to maximize employment opportunities and bring the East Newton Business Park NCP into compliance with the City of Surrey employment policies.

Application No.: 7920-0155-00

Page 4

#### **DEVELOPMENT PROPOSAL**

#### **Planning Considerations**

- The subject application includes the following components:
  - o An Official Community Plan amendment to increase the density of the Mixed Employment designation from 1.0 FAR to 1.3 FAR;
  - A Rezoning from One-acre Residential Zone (RA) to Comprehensive Development Zone (based on IB-3); and
  - o Development Permit for Form & Character.
- Only the proposed OCP amendment is being presented for Council's consideration at this
  time. Given the departure from the City's plans, policies, and practices that the proposal
  entails, it was deemed appropriate to consult Council on the larger density and land use issue
  before proceeding further with the detailed review of the design of the proposed building and
  site planning components.
- According to the applicant's proposal, the development would consist of a four storey
  building with industrial, general service and restaurant uses on the ground floors and office
  units above. All aspects of the design, including but not limited to density, massing, building
  articulation and site layout, are subject to review and change should Council choose to refer
  the application back to staff.
- The land uses within the proposed building are broken down by percentage of total floor area below:

Industrial Use: 5.2%
General Service Uses: 2.5%
Restaurant Use: 2.7%
Office Use: 89.6%

#### **Referrals**

Engineering: Formal referral comments provided by Engineering staff will be

finalized following the applicant and City staff agreeing on the

proposed density and land uses on the subject site.

Application No.: 7920-0155-00

Page 5

Parks, Recreation &

Culture:

Formal referral comments provided by Parks staff will be finalized following the applicant and City staff agreeing on the proposed

density and land uses on the subject site.

Trees & Landscaping: Formal referral comments provided by Trees & Landscaping staff

will be finalized following the applicant and City staff agreeing on

the proposed density and land uses on the subject site.

#### **POLICY & BY-LAW CONSIDERATIONS**

#### **Regional Growth Strategy**

- The property is designated Mixed Employment in Metro Vancouver's Regional Growth Strategy (RGS). According to the RGS, "Mixed Employment areas are intended for industrial, commercial and other employment related uses to help meet the needs of the regional economy.... Mixed Employment areas located outside of Urban Centres and Frequent Transit Development Areas may contain office and retail uses provided that they are at lower densities than typically higher density Urban Centres and Frequent Transit Development Areas."
- The proposal complies with the RGS land use designation for the site.

#### **Official Community Plan**

#### **Land Use Designation**

- The subject site is designated "Mixed Employment" in the Official Community Plan (OCP).
- The Mixed Employment designation allows density up to 1.0 FAR in this area. A maximum of 1.5 FAR is permitted within Frequent Transit Development Areas and Urban Centres, but the subject site does not fall into either of these categories.
- The proposed density at 1.3 FAR does not comply with the OCP land use designation for the site.

#### **Proposed Amendment**

- The applicant proposes an OCP amendment to increase the density permitted under the Mixed Employment designation from 1.0 FAR to 1.3 FAR.
- According to the OCP, "Mixed Employment areas located away from Urban Centres or Frequent Transit Development Areas should still accommodate industrial and commercial uses, but office and retail uses shall be at a much smaller, lower density scale." Office uses, general services uses, and restaurant uses are permitted under the Zoning Bylaw and within the Mixed Employment designation. However, these types of uses should be secondary to providing industrial uses within Mixed Employment designated lands.

Staff are not opposed to some office uses and other non-industrial uses as a component of the
proposed development. However, staff support for an OCP Amendment for an increase in
density under the Mixed Employment designation is contingent on providing an acceptable
level of industrial uses that meets the intent of the Mixed Employment designation for areas
outside of town centres.

#### Density

- Staff do not support the proposed OCP amendment for an increase in density from 1.0 to 1.3 FAR under the Mixed Employment designation based on the lack of industrial uses in the proposed building.
- According to the OCP, "Mixed Employment areas located away from Urban Centres or
  Frequent Transit Development Areas should still accommodate industrial and commercial
  uses, but office and retail uses shall be at a much smaller, lower density scale." Office uses,
  general services uses, and restaurant uses are permitted under the Zoning Bylaw and within
  the Mixed Employment designation. However, these types of uses should be secondary to
  providing industrial uses within Mixed Employment designated lands.
- If the proposed application is supported, the current Mixed Employment lands in the East Newton Business Park may come under pressure to shift to accommodate developments primarily focused on office development at the expense of future industrial uses.
- Staff are not opposed to some office uses and other non-industrial uses as a component of the
  proposed development. However, support for an OCP Amendment for an increase in density
  under the Mixed Employment designation is contingent on providing an acceptable level of
  industrial uses that meets the intent of the Mixed Employment designation for areas outside
  of town centres.
- The Newton Town Centre is approximately 3 kilometres from the subject site. Under the recently-updated Newton Town Centre plan, there are many redevelopment opportunities and mixed-use development is encouraged. Although densification of this Town Centre would have significant benefit for the community and the City as a whole, there has been limited development proposals. If areas around the Town Centre are permitted to densify with office space at the expense of land available for industrial uses, it will be very difficult to stimulate similar office use development within the Town Centre itself.
- An increase in density to facilitate an expansion in employment uses is not opposed by staff
  within the East Newton Business Park at this site. However, where a density increase is
  proposed on lands that are ideal for industrial development, other land uses should be
  considered ancillary to industrial uses. The current proposal requires an increase in density to
  accommodate additional uses that are not industrial. Staff have significant concerns that such
  a development could be precedent-setting for other sites on the interior of the East Newton
  Business Park.

#### **Themes/Policies**

• E 1.1: Ensure a sufficient supply of employment lands in Surrey, including designated industrial lands, to meet the current and future needs of the local and regional economy.

(This application could be precedent setting in encouraging future office development within the interior of the East Newton Business Park instead of achieving industrial uses on these lands.)

• E 1.19: Direct office uses, institutions and major retail centres to locations accessible by public transit such as City Centre, Town Centres and Frequent Transit Corridors.

(The applicant proposes an OCP Amendment for a density increase to achieve additional office use space on site. A density increase is better utilized for accommodating industrial uses within the East Newton Business Park. Additional office space should be located within the Newton Town Centre.)

• E 1.21: Support the vitality of Mixed Employment Areas and uses without compromising the role and composition of existing Town Centres.

(This application proposes an OCP Amendment for an increase in density to accommodate additional office uses as a component of the development. The application could be precedent-setting and may encourage the development focused on office development outside of the Newton Town Centre, which is a more appropriate location for large scale office space.)

#### Surrey Employment Lands Strategy (2008)

Surrey's Employment Lands Strategy, adopted by Council in 2008, outlines the City's commitment to maintaining employment lands for employment uses. This document identifies a recommended strategy option which advises that integrated industrial/office (i.e. industrial/office) may be considered in Industrial areas provided a number of stipulations can be met. One of the points of reference in the strategy advises that the proposed development should not affect the operations of adjacent existing and potential future industrial activity in the area.

(This application could be precedent setting in encouraging future office development within the interior of the East Newton Business Park instead of achieving industrial uses on these lands.)

#### **Secondary Plans**

#### Land Use Designation

- The subject site is designated "Business Park" in the East Newton Business Park Neighbourhood Concept Plan (NCP).
- The proposal complies with the NCP land use designation for the site.

#### **PUBLIC ENGAGEMENT**

• Pre-notification letters were sent on June 1, 2022, and the Development Proposal Signs were installed on June 6, 2022. Staff have not received any responses from the public on the proposal to date.

#### **DEVELOPMENT PERMITS**

#### Form and Character Development Permit Requirement

- This Planning Report is focused on the appropriateness of the proposed land uses and the
  percentage of the FAR designated for industrial uses as part of the development. The
  application is subject to a Form and Character Development Permit and detailed application
  review.
- The applicant has submitted detailed architectural drawings for the proposed mixed use building. The designs have been through several iterations and reviews by City staff since the application intake date of June 25, 2020. Staff are seeking a recommendation to address the lack of industrial uses proposed within the mixed use building prior to advancing further design reviews.

#### PROJECT EVALUATION

#### Applicant's Rationale

- The applicant has provided rationale in support of their proposed Official Community Plan (OCP) amendment for density. Key points from the applicant's rationale include the following (with staff comments in italics):
  - The OCP, NCP or Zoning By-law do not include any restrictions or regulations in regard to allowable percentage of the floor area designated for office use versus other uses. The proposed area of the offices was determined by the demand of the local businesses which expressed their intention of getting office space in the proposed development. The proposed uses for the ground floor were also based on the requests from the local businesses.
  - According to the applicant's marketing team research, there is a demand for small eating establishments in this area serving occupants of the Business Park, as well as a strong demand for general services and office space.
  - Several design reviews and revisions have occurred over the last two years in response to comments from City staff. At this stage of the project, after multiple revisions to the site and building design, any additional delays, related to the new revisions of the building program and its design, would have a very negative impact on the budget and feasibility of the project.

(Staff note that at the outset of the application review the concern over the large percentage of office uses was identified and relayed to the applicant. However, reviews of the application continued to advance in order to make progress on other issues.)

- o In response to City staff comments that the restaurant use is more appropriate for Town Centres as opposed to a Business Park, due to the small area of the restaurant space proposed on the 1st floor of the building, it is designated as a coffee shop / sweet shop with an element of production of sweets, serving the workers of the proposed development and other businesses of the Business Park.
- o The proposed uses for this development are based on the IB-3 Zoning. The applicant and City staff have had numerous discussions on the appropriate uses for the site dating back to 2019. The applicant is proposing uses on the subject site that are similar to 6638 152A Street and 6678 152 Street.

(Staff note that 6638 - 152A Street is across 66 Avenue to the North of the subject site. Staff note that Development Application Nos. 7912-0086-00 and 7915-0148-00 were proposed at 6638 - 152A Street to facilitate a mixed-use building with the first floor units intended as industrial and the  $2^{nd}$  floor as a banquet hall. A building height variance was considered based on rationale that this would allow for small-scale industrial uses to be accommodated on the first floor in order to preserve the industrial character of the area.

6678 – 152 Street is approximately 150 metres northwest of the subject site, on the edge of the East Newton Business Park fronting onto an arterial road (152 Street).

#### **Staff Rationale**

While the applicant's proposed increase in office use may be market viable, there are many more appropriate areas in the City, and in Newton Town Centre in particular, where a focus on office development is preferred from a land use mix perspective.

There are several key concerns with the lack of industrial uses proposed on site while requesting an increase in density for office uses:

- o The protection of employment lands is a key objective of the City of Surrey. These policies seek to "encourage the full utilization and efficient use of industrial and other employment lands in order to maximize jobs and economic activity per hectare." The proposal has the possibility of encouraging office development within the East Newton Business park at the expense of achieving industrial development within the interior of the business park.
- o There are ample opportunities for office use development in Newton Town Centre which would benefit significantly from new office development. Allowing mixed-use development with significant non-industrial uses will erode the development potential and vitality of the Town Centre and threaten land within the East Newton Business Park that are ideal for industrial development. Conversely, the supply of employment lands is limited throughout the City and must be protected.
- The proposed density of the development (1.3 FAR) is not supported based on the lack of industrial use proposed under the application. The industrial land use accounts for only 5% of the total FAR of the building.

- Recently approved Development Applications within the East Newton Business Park NCP have provided higher percentage of industrial uses:
  - Development Application no. 7919-0322-00 achieved final adoption on January 31, 2022, to rezone a site on the northern end of the business park from RA to IB-3 and subdivision into 3 industrial lots with a general development permit. The proposal indicates 5 mixed use buildings to ultimately be proposed each with a percentage of industrial uses greater than 39% of the total FAR for each building.
  - Development Application no. 7918-0438-00 achieved final adoption on November 4, 2019, to rezone 15315 – 66 Avenue to a CD Zone with a development permit and development variance permit to allow for a mixed use building. The proposed percentage of industrial uses on site account for 23% of the total floor area for the building.
- The East Newton Business Park NCP area was planned to support employment lands and is designated predominately as "Business Park". The NCP envisioned low-impact business park uses such as high-tech industries, research and development companies, light industrial/manufacturing, and corporate head offices under the former "Live & Work (or future business park)" designation. This designation was replaced with the "Business Park" designation under a NCP Amendment approved on March 9, 2020 (Corporate Report no. Ro51). The lack of industrial uses with the increase density of additional office space under the proposal would be more appropriately placed in an Office Park rather than a Business Park.

#### RECOMMENDATION

In light of the broader and longer-term plans of the City to protect employment lands and areas ideal for industrial development and encourage large-scale office uses in Town Centres, staff is not supportive of the proposed development, in its current form.

Accordingly, staff recommends that the subject application be referred back to staff to work with the applicant on increasing the percentage of industrial land uses to be accommodated under the application.

Page 11

#### INFORMATION ATTACHED TO THIS REPORT

The following information is attached to this Report:

Appendix I. Site Plan and Building Elevations
Appendix II. East Newton Business Park NCP Plan

Appendix III. OCP Redesignation Map

approved by Shawn Low

Jeff Arason Acting General Manager Planning and Development

WS/cm

# COPIES OF APPENDICIES ARE AVAILABLE AT THE CITY CLERK'S OFFICE