

Phase 1 Open House








**CFAS Open House** 

Photo Contest Winners #SurreyCoastal



## **Activity**




**Gail Stephan** 

Under crescent beach pier.... Great place to take a long exposure any time of year!



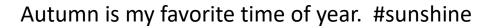


### **Nature**



borntodub (William Churchill-Browne)







### Storm



Simrandevgun (Simran Devgun) #solace #truesurrey







#### **Project Overview**

- 2011 Provincial Guidelines on sea level rise published
- Outlined expected sea level rise and flood protection requirements
- 2012 report estimated the cost to adapt flood protection to meet the rise in sea level predicted by 2100
- \$9.5 Billion estimate for Lower Mainland
  - Estimate of works in Surrey, \$1.5B

LEGEND:

EXISTING DIKE

EXISTING DIKE (NON-STANDARD)

LOW LYING SHORELINES WITH NO DIKE



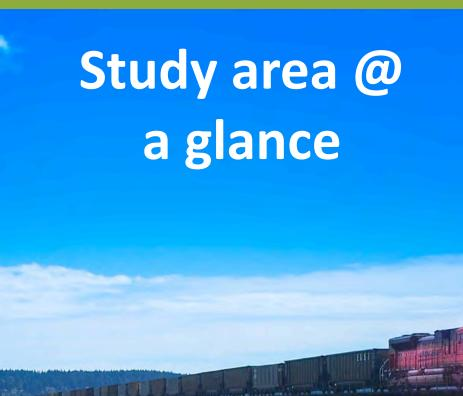
## SURREY COASTAL FLOOD ADAPTATION STRATEGY (CFAS)

- Mayor & Council adopted recommendations to develop a Coastal Strategy Feb 22, 2016 under Corporate Report No. R034;2016
  - Continuing commitment to participatory planning
- CFAS anticipated to be complete by end of 2018
- Large study area with many communities, stakeholders and partners









#### **COMMUNITIES AND PEOPLE**

Many residential areas and neighbourhoods
Semiahmoo First Nation
1,500+ residents
Approximately 20% of Surrey's land area

#### PARKS AND ENVIRONMENT

Destination regional and City parks
Beaches and recreation areas
Critical foreshore, coastal, and riparian areas

#### LOCAL AND REGIONAL ECONOMY

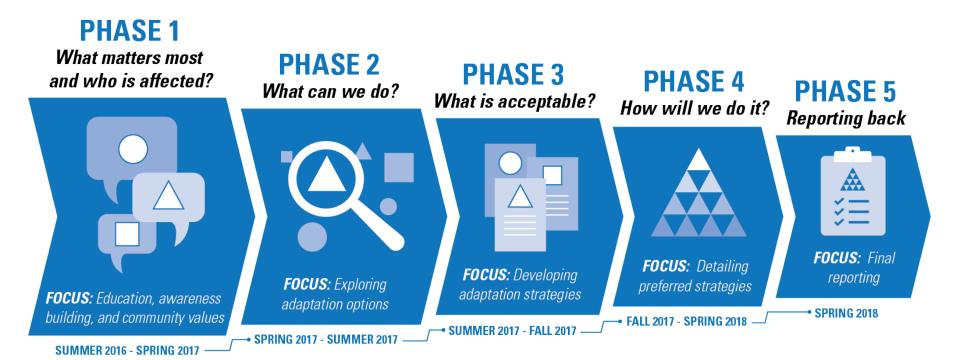
700+ jobs
Over \$100M in annual farm gate revenue
Over \$1B in assessed property value
Almost \$25B annual truck and rail freight traffic

#### **INFRASTRUCTURE**

Over 10km of Provincial Highways
Over 200,000 vehicle trips a day
Over 30km of railway (freight, passenger)



## **Surrey CFAS Process**





**CFAS Open House** 

### **COASTAL FLOODING & SEA LEVEL RISE**



## Surrey's Coastal Floodplain



- A natural floodplain
- Regularly experiences coastal flooding
- Ocean-driven flooding (storm surges, king tides)
- River-driven flooding (rain storms, rapid snow melt)





# **Coastal Flooding in Surrey** 192<sup>nd</sup> Street January 1968





## **Flood Management**

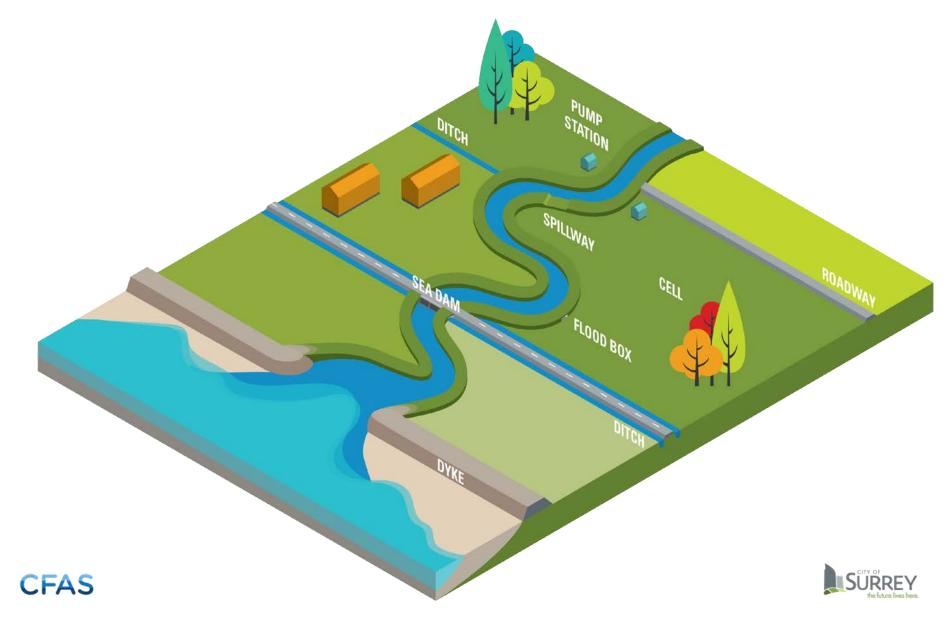
- A long history of work
- 1890's first dykes







## Flood management



#### COASTAL AND RIVER FLOODING

1900 1910 2100 2100 Major Coastal and River Flood Events Metre A Changing Shoreline In 1890, dyking of Mud Bay begins. Shortly afterwards, dyking and damming of the Serpentine and Nicomekl Rivers begins. By 1953, a timber sea wall at Crescent Beach is constructed. Since then, residents of Surrey's Coastal Floodplain have relied on a system of dykes and sea dams to protect themselves from ocean and river flooding. An Evolving Future Sea Level Rise As our climate continues to change and sea levels continue to rise over the coming years, it is anticipated that the frequency and intensity of major coastal and river floods will also increase. The Province has directed municipalities to plan for at least 1m sea level rise by 2100. In Surrey, and elsewhere in the Lower Mainland, most drainage systems are not designed for projected changes





### **Climate Change and Coastal Floods**

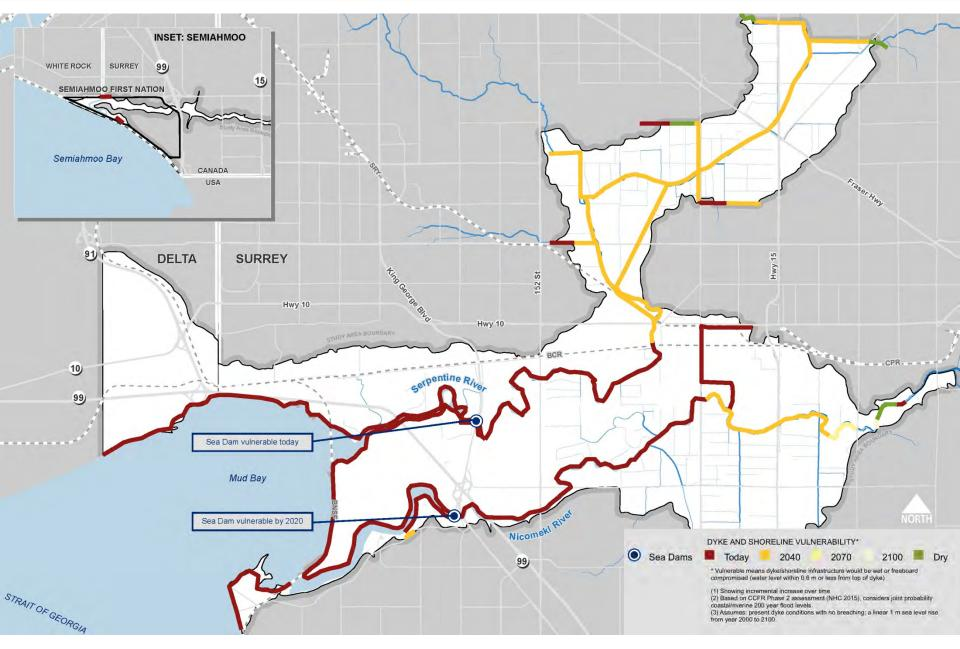
- Coastal cities around the world are facing same challenges
- Province directed municipalities to plan for at least 1 m sea level rise by 2100
- In Surrey and elsewhere most drainage systems not designed for projected changes















### **Extreme Floods**

- Climate change is affecting intensity and frequency of storms and flood events
- Extreme floods of today become more frequent in the future











## **Flood Frequency** 0.5% chance of an extreme flood today

## **Flood Frequency** 50% chance of an extreme flood in 2100

## **Hazards and Impacts**



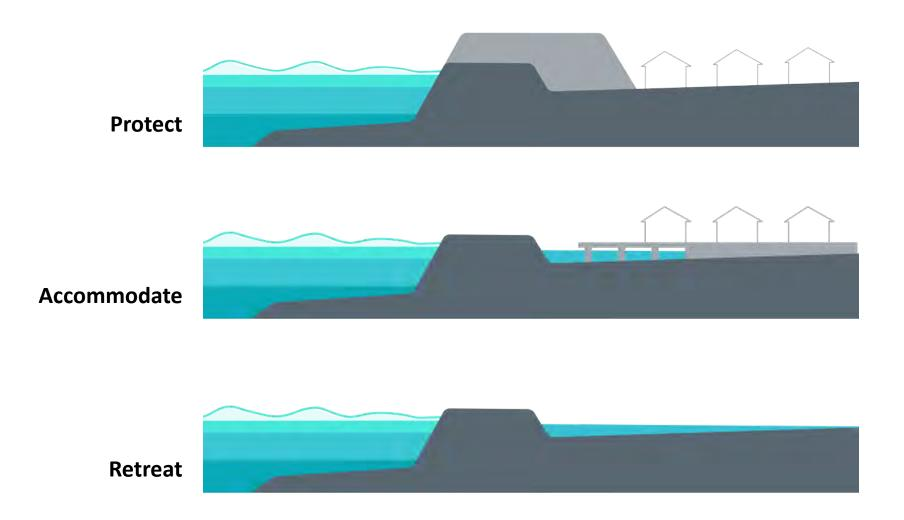
- Agriculture
- Community and Residential
- Environment and Recreation
- Transportation and Infrastructure
- Local and Regional Economy





CFAS Open House **ADAPTATION PATHWAYS** 


## **Adaptation Approaches**







## **Adaptation Approaches**




**Combination** 

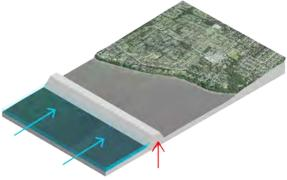




## Protect



Offshore Barrier Islands



Offshore Sea Barrier





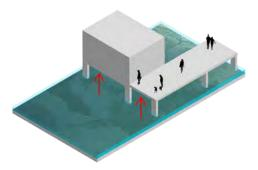




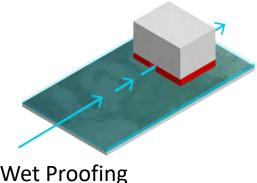





## **Accommodate**



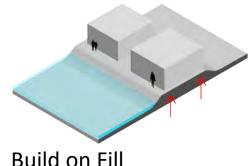
**Raised Structures** 



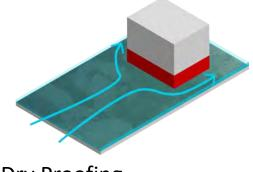
Wet Proofing



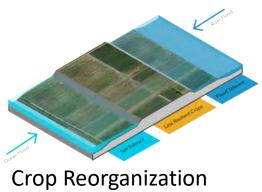
Wetland Restoration



**Build on Fill** 



**Dry Proofing** 



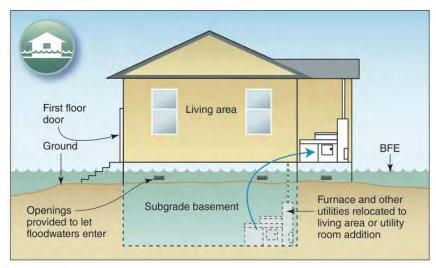






#### Housing on pile foundations in Rotterdam

http://frameworks.ced.berkeley.edu/2015/a-modest-proposal-adapting-to-sea-level-rise/





#### Coastal marsh restoration

https://blog.savesfbay.org/2014/04/climate-report-supports-wetland-restoration-as-sea-level-rise-adaptation-strategy/

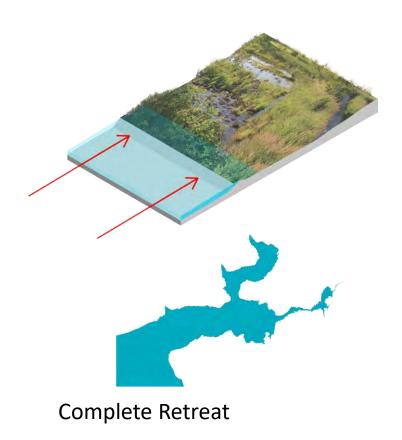
## Wet Proofing Strategies

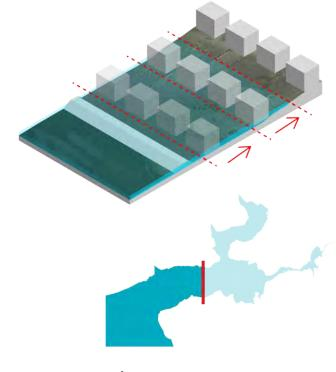
http://cnycn.org/2014/10/copin g-with-big-flood-insurancechanges-in-nyc-part-ivmitigation/





## Retreat





Managed Retreat







Retreat at Abbotts Hall Farm, Essex UK http://factfile.org/8-facts-about-abbotts-hall-farm





### **Learning from International Experts**















LANDSCAPE ARCHITECTS

Alexander Herrebout Jorne van de Water



FLOOD RISK CONSULTANT

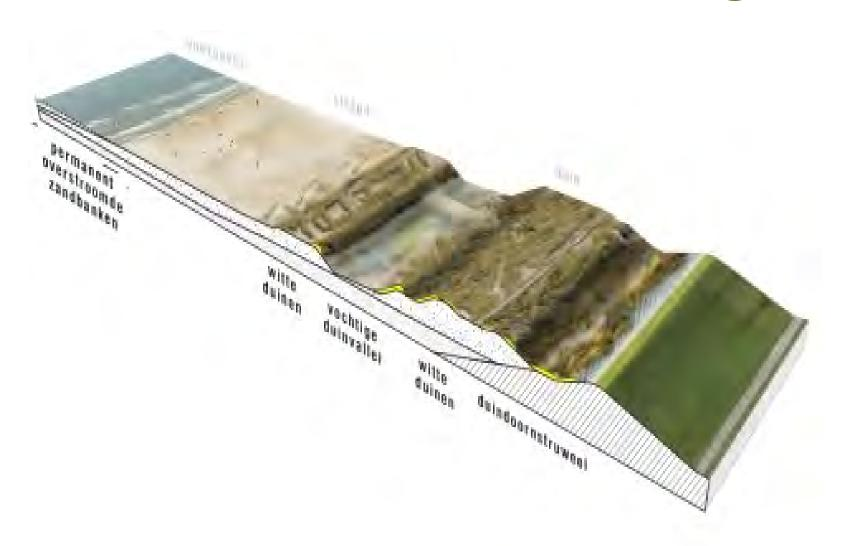
Ric Huting




### Markerwadden



## Hondsbossche zeewering



## **Sand Engine**



## Houtribdijk



### **Dike reinforcement Ameland**



## Afsluitdijk



### Noordwaard



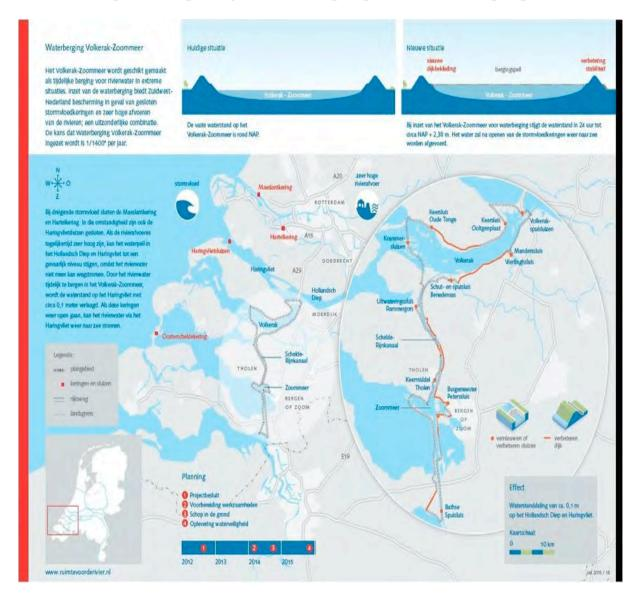
# **IJsseldelta bypass**



## Ruimte voor de Waal Nijmegen



### Volkerak Zoommeer




#### **NIEUWE KWELDERS**



#### **BESTAANDE SITUATIE**




#### **INGREEP: PALENGRID**



ingreep: plaatsen palengrid

#### **CLIMAX: SOORTENRIJKDOM EN GEBRUIK**



#### **NIEUWE KWELDERS**



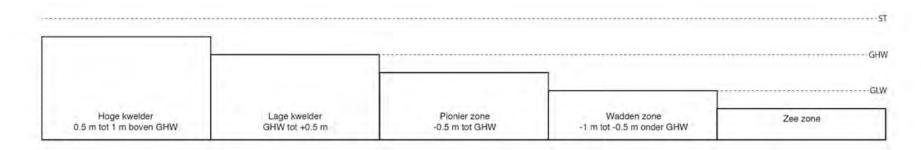
#### **NIEUWE KWELDERS**




#### **BESTAANDE KWELDERS**

#### Soortenmatrix






#### **BESTAANDE SITUATIE**



### INGREEP: VERGRAVEN, VERSTEVIGEN DIJK MET GEWONNEN KLEI



ingreep: vergraven, klei wordt gebruikt om de dijk te verstevigen

#### **CLIMAX: SOORTENRIJKDOM EN GEBRUIK**



#### **BESTAANDE KWELDERS**



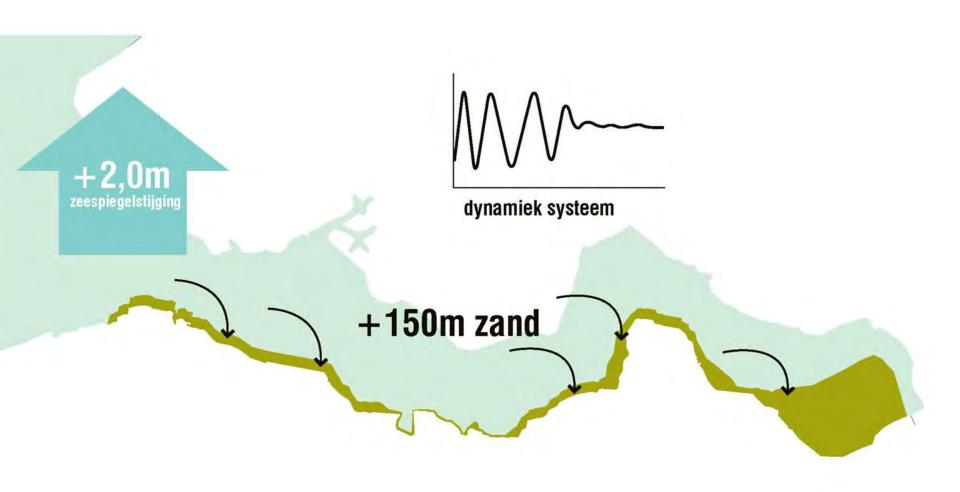
#### NIEUWE ZOETWATERSPUI ZORGT VOOR GELEIDELIJKE OVERGANGEN



#### **GRADIENTRIJKE DIJK**



### **SPUISLUIS**

















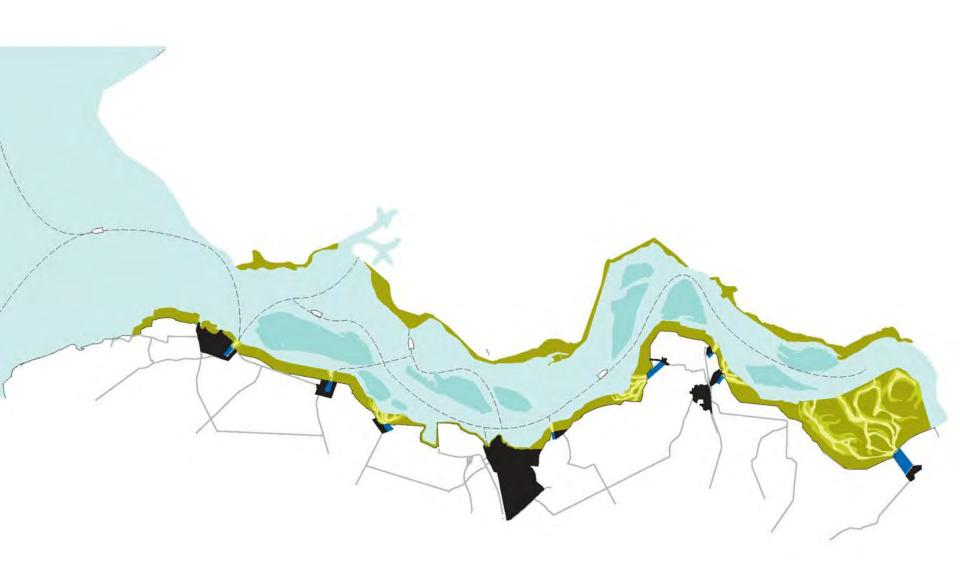




















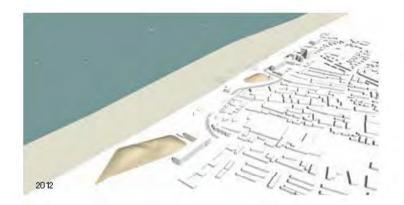



#### Ontwerpen aan de zandige kust

Integrale toekomstperspectieven voor het Waddengebied de Hollandse Kustboog en de Noordkust Walcheren



- Delta programma Kust - TU Delft - Gemeente Den Haag - Provincie Fryslân - Provincie Zuid-Holland - Provincie Noord-Holland - Provincie Zeeland - Van Oord - Stimuleringsfonds Creatieve Industrie -



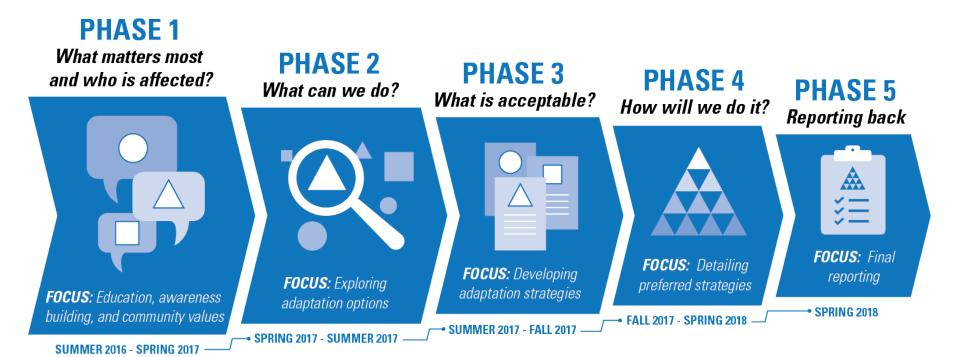








### **CFAS Next Steps**

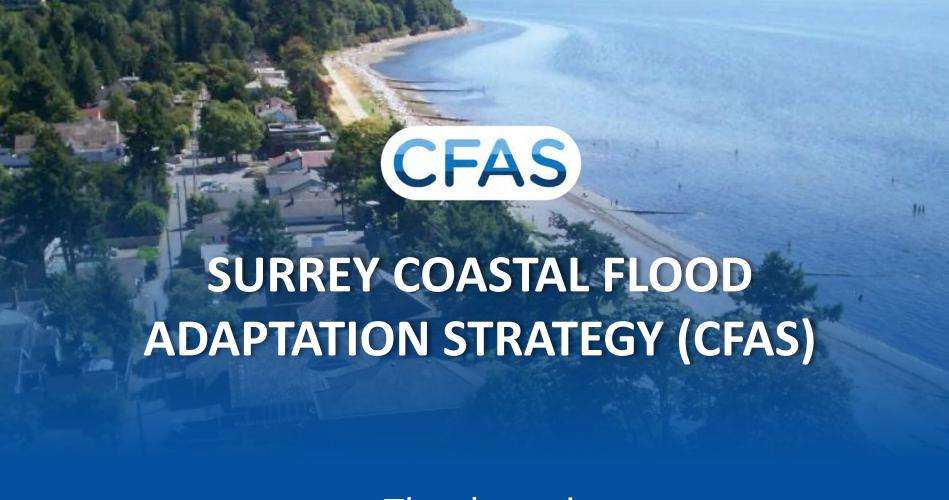




### More information?







Thank you!





